Title Eastern Meadows-Southlake Estates-Greenbrook-Green Acres-Rosehill Acreage Drainage Study Update



ID# 031000105

Sponsor (name of entity, not person) 03003265

RFPG recommend? Yes Reason for Recommendation

Action aligns with goals and meets TWDB guidance

#### **Study Details**

Study type Project Planning

Study description Area 10

New Hydrologic or Hydraulic model? Yes Emergency Need? No Existing/Anticipated models in near term? Yes

County Dallas Watershed HUC# (if known) 120301060409,120301060408,120301060501,120301060503

Drainage area (Square miles, est.) 13 Goal(s) 03000005, 03000006, 03000009, 03000010

## **100-Year Flood Risk Summary**

Population at risk 24 # of structures 13 Critical facilities 2

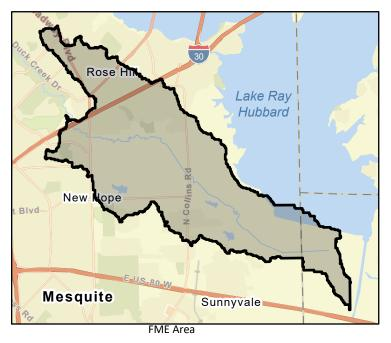
Flood risk type: Riverine? Yes Coastal? No Local? No Playa? No Other? No

Farm/Ranch land impacted (acres) 629 Roadway(s) impacted (length) 2

Number of low water crossings 1 Historical road closures -

## **Estimated Cost and Funding Availability**

Total Cost \$81,000 Amount of Available Funding 8,100 Federal funding availability Yes





Title La Prada 7 & 8 Drainage Study Update



ID# 031000106

Sponsor (name of entity, not person) 03003265

RFPG recommend? Yes Reason for Recommendation

Action aligns with goals and meets TWDB guidance

#### **Study Details**

Study type Project Planning

Study description Area 11

New Hydrologic or Hydraulic model? Yes Emergency Need? No Existing/Anticipated models in near term? Yes

County Dallas Watershed HUC# (if known) 120301060408,120301060501

Drainage area (Square miles, est.) 6 Goal(s) 03000005, 03000006, 03000009, 03000010

## **100-Year Flood Risk Summary**

Population at risk 863 # of structures 232 Critical facilities 2

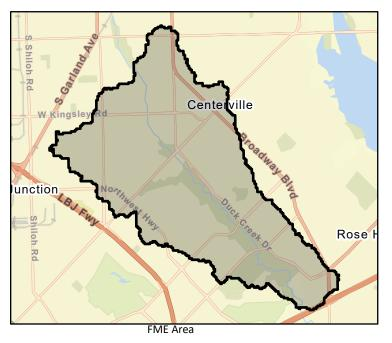
Flood risk type: Riverine? Yes Coastal? No Local? No Playa? No Other? No

Farm/Ranch land impacted (acres) 45 Roadway(s) impacted (length) 4

Number of low water crossings 5 Historical road closures -

## **Estimated Cost and Funding Availability**

Total Cost \$50,000 Amount of Available Funding 5,000 Federal funding availability Yes





Title Gatewood Drainage Study Update



ID# 031000107

Sponsor (name of entity, not person) 03003265

RFPG recommend? Yes Reason for Recommendation

Action aligns with goals and meets TWDB guidance

#### **Study Details**

Study type Project Planning

Study description Area 12

New Hydrologic or Hydraulic model? Yes Emergency Need? No Existing/Anticipated models in near term? Yes

County Dallas Watershed HUC# (if known) 120301060408,120301060501

Drainage area (Square miles, est.) 6 Goal(s) 03000005, 03000006, 03000009, 03000010

## **100-Year Flood Risk Summary**

Population at risk 863 # of structures 232 Critical facilities 2

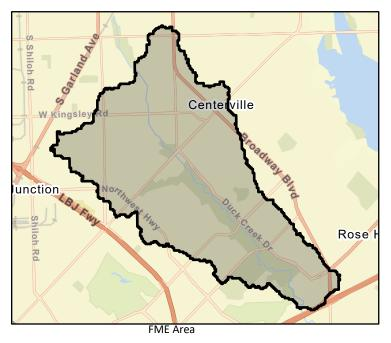
Flood risk type: Riverine? Yes Coastal? No Local? No Playa? No Other? No

Farm/Ranch land impacted (acres) 45 Roadway(s) impacted (length) 4

Number of low water crossings 5 Historical road closures -

## **Estimated Cost and Funding Availability**

Total Cost \$50,000 Amount of Available Funding 5,000 Federal funding availability Yes





Title Curtis Drive Drainage Study Update



ID# 031000108

Sponsor (name of entity, not person) 03003265

RFPG recommend? Yes Reason for Recommendation

Action aligns with goals and meets TWDB guidance

#### **Study Details**

Study type Project Planning

Study description Area 13

New Hydrologic or Hydraulic model? Yes Emergency Need? No Existing/Anticipated models in near term? Yes

County Dallas Watershed HUC# (if known) 120301060408,120301060501

Drainage area (Square miles, est.) 5 Goal(s) 03000005, 03000006, 03000009, 03000010

## **100-Year Flood Risk Summary**

Population at risk 298 # of structures 40 Critical facilities 0

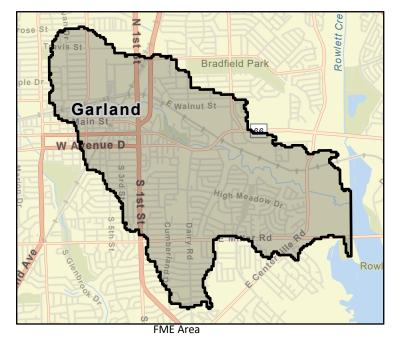
Flood risk type: Riverine? Yes Coastal? No Local? No Playa? No Other? No

Farm/Ranch land impacted (acres) 7 Roadway(s) impacted (length) 2

Number of low water crossings 5 Historical road closures -

## **Estimated Cost and Funding Availability**

Total Cost \$50,000 Amount of Available Funding 5,000 Federal funding availability Yes





Title Center Creek Plaza 8 Southgate Estates Drainage Study Update



ID# 031000109

Sponsor (name of entity, not person) 03003265

RFPG recommend? Yes Reason for Recommendation

Action aligns with goals and meets TWDB guidance

#### **Study Details**

Study type Project Planning

Study description Area 14

New Hydrologic or Hydraulic model? Yes Emergency Need? No Existing/Anticipated models in near term? Yes

County Dallas Watershed HUC# (if known) 120301060408,120301060501

Drainage area (Square miles, est.) 6 Goal(s) 03000005, 03000006, 03000009, 03000010

## **100-Year Flood Risk Summary**

Population at risk 863 # of structures 232 Critical facilities 2

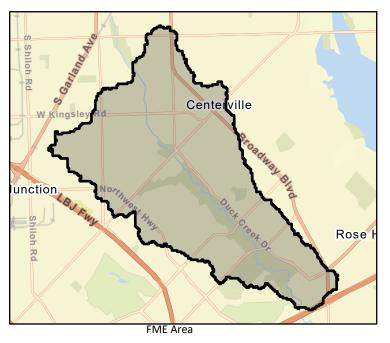
Flood risk type: Riverine? Yes Coastal? No Local? No Playa? No Other? No

Farm/Ranch land impacted (acres) 45 Roadway(s) impacted (length) 4

Number of low water crossings 5 Historical road closures -

## **Estimated Cost and Funding Availability**

Total Cost \$50,000 Amount of Available Funding 5,000 Federal funding availability Yes





Title Bluffview Drainage Study Update



ID# 031000110

Sponsor (name of entity, not person) 03003265

RFPG recommend? Yes Reason for Recommendation

Action aligns with goals and meets TWDB guidance

## **Study Details**

Study type Project Planning

Study description Area 15

New Hydrologic or Hydraulic model? Yes Emergency Need? No Existing/Anticipated models in near term? Yes

County Dallas Watershed HUC# (if known) 120301060409,120301060408,120301060501

Drainage area (Square miles, est.) 6 Goal(s) 03000005, 03000006, 03000009, 03000010

## **100-Year Flood Risk Summary**

Population at risk 26 # of structures 10 Critical facilities 0

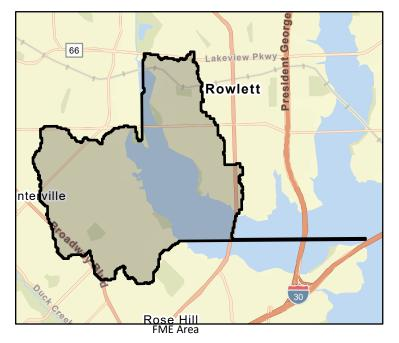
Flood risk type: Riverine? Yes Coastal? No Local? No Playa? No Other? No

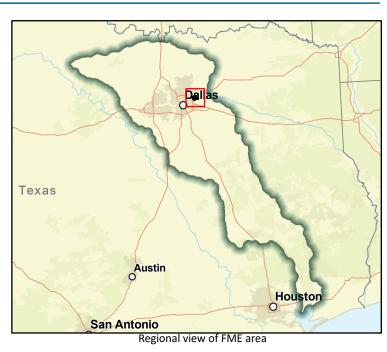
Farm/Ranch land impacted (acres) 85 Roadway(s) impacted (length) 1

Number of low water crossings 2 Historical road closures -

## **Estimated Cost and Funding Availability**

Total Cost \$150,000 Amount of Available Funding 15,000 Federal funding availability Yes





Title Camelot Drainage Study Update



ID# 031000111

Sponsor (name of entity, not person) 03003265

RFPG recommend? Yes Reason for Recommendation Action aligns with goals and meets TWDB guidance

#### **Study Details**

Study type **Project Planning** 

Study description Area 16

New Hydrologic or Hydraulic model? Yes Emergency Need? No Existing/Anticipated models in near term? Yes

Watershed HUC# (if known) 120301060406,120301060407,120301060408,120301060501 County Dallas

Drainage area (Square miles, est.) 14 Goal(s) 03000005, 03000006, 03000009, 03000010

## 100-Year Flood Risk Summary

Critical facilities 1 Population at risk 471 # of structures 117

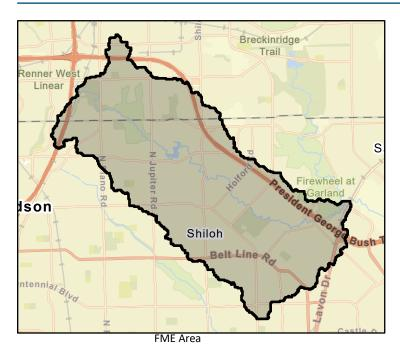
Coastal? No Local? No Flood risk type: Riverine? Yes Playa? No Other? No

Farm/Ranch land impacted (acres) 65 Roadway(s) impacted (length) 3

Number of low water crossings Historical road closures

## **Estimated Cost and Funding Availability**

**Total Cost** \$50,000 Amount of Available Funding 5,000 Federal funding availability Yes





Title Downtown Drainage Study Update



ID# 031000112

Sponsor (name of entity, not person) 03003265

RFPG recommend? Yes Reason for Recommendation City split their projects within watersheds. No need for a DMP.

#### **Study Details**

Study type **Project Planning** 

Study description Area 17

New Hydrologic or Hydraulic model? Yes Existing/Anticipated models in near term? Yes Emergency Need? No

Watershed HUC# (if known) 120301060408,120301060501 County Dallas

Drainage area (Square miles, est.) 5 Goal(s) 03000005, 03000006, 03000009, 03000010

## 100-Year Flood Risk Summary

Critical facilities 0 Population at risk 298 # of structures 40

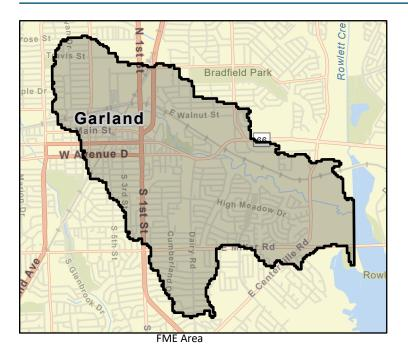
Coastal? No Local? No Flood risk type: Riverine? Yes Playa? No Other? No

Farm/Ranch land impacted (acres) 7 Roadway(s) impacted (length) 2

Number of low water crossings Historical road closures

## **Estimated Cost and Funding Availability**

**Total Cost** \$150,000 Amount of Available Funding 15,000 Federal funding availability Yes





Title Main & Wilson Streets Drainage Study Update



ID# 031000113

Sponsor (name of entity, not person) 03003265

RFPG recommend? Yes Reason for Recommendation

Action aligns with goals and meets TWDB guidance

#### **Study Details**

Study type Project Planning

Study description Area 18

New Hydrologic or Hydraulic model? Yes Emergency Need? No Existing/Anticipated models in near term? Yes

County Dallas Watershed HUC# (if known) 120301060407,120301050105,120301060408,120301060501

Drainage area (Square miles, est.) 13 Goal(s) 03000005, 03000006, 03000009, 03000010

## 100-Year Flood Risk Summary

Population at risk 4,557 # of structures 348 Critical facilities 4

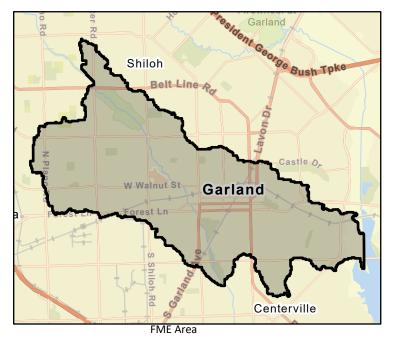
Flood risk type: Riverine? Yes Coastal? No Local? No Playa? No Other? No

Farm/Ranch land impacted (acres) 8 Roadway(s) impacted (length) 9

Number of low water crossings 12 Historical road closures -

## **Estimated Cost and Funding Availability**

Total Cost \$50,000 Amount of Available Funding 5,000 Federal funding availability Yes





Title Royal Crest-Meadowview Drainage Study Update



ID# 031000114

Sponsor (name of entity, not person) 03003265

RFPG recommend? Yes Reason for Recommendation

Action aligns with goals and meets TWDB guidance

## **Study Details**

Study type Project Planning

Study description Area 19

New Hydrologic or Hydraulic model? Yes Emergency Need? No Existing/Anticipated models in near term? Yes

County Dallas Watershed HUC# (if known) 120301060409,120301060408,120301060501

Drainage area (Square miles, est.) 6 Goal(s) 03000005, 03000006, 03000009, 03000010

## 100-Year Flood Risk Summary

Population at risk 26 # of structures 10 Critical facilities 0

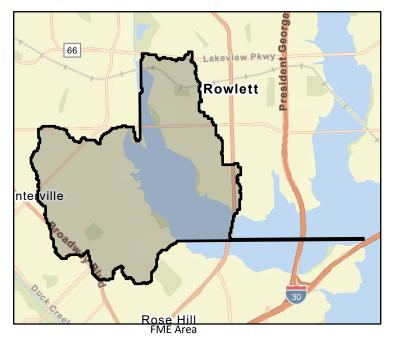
Flood risk type: Riverine? Yes Coastal? No Local? No Playa? No Other? No

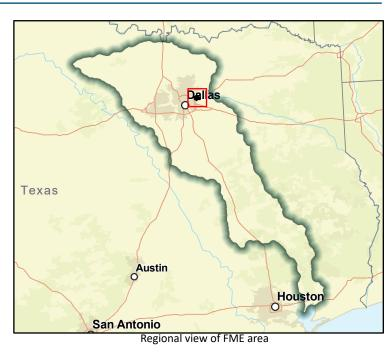
Farm/Ranch land impacted (acres) 85 Roadway(s) impacted (length) 1

Number of low water crossings 2 Historical road closures -

## **Estimated Cost and Funding Availability**

Total Cost \$50,000 Amount of Available Funding 5,000 Federal funding availability Yes





Title Garvon West, Innovation & Kingsley Ind. Park Drainage Study Update



ID# 031000115

Sponsor (name of entity, not person) 03003265

RFPG recommend? Yes Reason for Recommendation A

Action aligns with goals and meets TWDB guidance

#### **Study Details**

Study type Project Planning

Study description Area 20

New Hydrologic or Hydraulic model? Yes Emergency Need? No Existing/Anticipated models in near term? Yes

County Dallas Watershed HUC# (if known) 120301050105,120301060501

Drainage area (Square miles, est.) 5 Goal(s) 03000005, 03000006, 03000009, 03000010

## 100-Year Flood Risk Summary

Population at risk 1,298 # of structures 219 Critical facilities 1

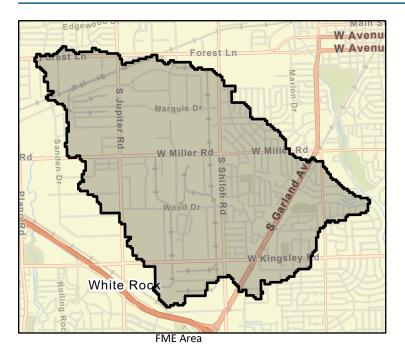
Flood risk type: Riverine? Yes Coastal? No Local? No Playa? No Other? No

Farm/Ranch land impacted (acres) 0 Roadway(s) impacted (length) 4

Number of low water crossings 9 Historical road closures

## **Estimated Cost and Funding Availability**

Total Cost \$150,000 Amount of Available Funding 15,000 Federal funding availability Yes





Title Northlake & Castlewood Drainage Study Update



ID# 031000116

Sponsor (name of entity, not person) 03003265

RFPG recommend? Yes Reason for Recommendation

Action aligns with goals and meets TWDB guidance

#### **Study Details**

Study type Project Planning

Study description Area 21

New Hydrologic or Hydraulic model? Yes Emergency Need? No Existing/Anticipated models in near term? Yes

County Dallas Watershed HUC# (if known) 120301060407,120301060408

Drainage area (Square miles, est.) 4 Goal(s) 03000005, 03000006, 03000009, 03000010

## 100-Year Flood Risk Summary

Population at risk 305 # of structures 69 Critical facilities 1

Flood risk type: Riverine? Yes Coastal? No Local? No Playa? No Other? No

Farm/Ranch land impacted (acres) 96 Roadway(s) impacted (length) 2

Number of low water crossings 3 Historical road closures

## **Estimated Cost and Funding Availability**

Total Cost \$56,000 Amount of Available Funding 5,600 Federal funding availability Yes





Title Legend Drive Drainage Study Update



ID# 031000117

Sponsor (name of entity, not person) 03003265

RFPG recommend? Yes Reason for Recommendation

Action aligns with goals and meets TWDB guidance

#### **Study Details**

Study type Project Planning

Study description Area 22

New Hydrologic or Hydraulic model? Yes Emergency Need? No Existing/Anticipated models in near term? Yes

County Dallas Watershed HUC# (if known) 120301060408,120301060501

Drainage area (Square miles, est.) 5 Goal(s) 03000005, 03000006, 03000009, 03000010

## 100-Year Flood Risk Summary

Population at risk 298 # of structures 40 Critical facilities 0

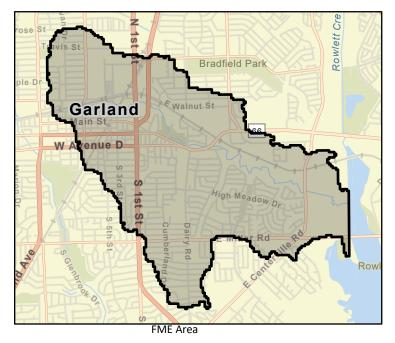
Flood risk type: Riverine? Yes Coastal? No Local? No Playa? No Other? No

Farm/Ranch land impacted (acres) 7 Roadway(s) impacted (length) 2

Number of low water crossings 5 Historical road closures -

## **Estimated Cost and Funding Availability**

Total Cost \$50,000 Amount of Available Funding 5,000 Federal funding availability Yes





Title Brazos Drive Drainage Study Update



ID# 031000118

Sponsor (name of entity, not person) 03003265

RFPG recommend? Yes Reason for Recommendation

Action aligns with goals and meets TWDB guidance

#### **Study Details**

Study type Project Planning

Study description Area 23

New Hydrologic or Hydraulic model? Yes Emergency Need? No Existing/Anticipated models in near term? Yes

County Dallas Watershed HUC# (if known) 120301060408,120301060501

Drainage area (Square miles, est.) 6 Goal(s) 03000005, 03000006, 03000009, 03000010

## 100-Year Flood Risk Summary

Population at risk 863 # of structures 232 Critical facilities 2

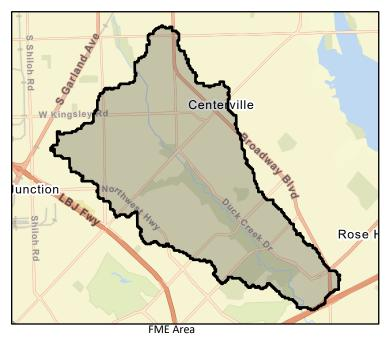
Flood risk type: Riverine? Yes Coastal? No Local? No Playa? No Other? No

Farm/Ranch land impacted (acres) 45 Roadway(s) impacted (length) 4

Number of low water crossings 5 Historical road closures -

## **Estimated Cost and Funding Availability**

Total Cost \$50,000 Amount of Available Funding 5,000 Federal funding availability Yes





Title Sweetbriar-Glenrose Alley Drainage Study Update



ID# 031000119

Sponsor (name of entity, not person) 03003265

RFPG recommend? Yes Reason for Recommendation

Action aligns with goals and meets TWDB guidance

#### **Study Details**

Study type Project Planning

Study description Area 26

New Hydrologic or Hydraulic model? Yes Emergency Need? No Existing/Anticipated models in near term? Yes

County Dallas Watershed HUC# (if known) 120301060407,120301050105,120301060408,120301060501

Drainage area (Square miles, est.) 9 Goal(s) 03000005, 03000006, 03000009, 03000010

## 100-Year Flood Risk Summary

Population at risk 4,259 # of structures 308 Critical facilities 4

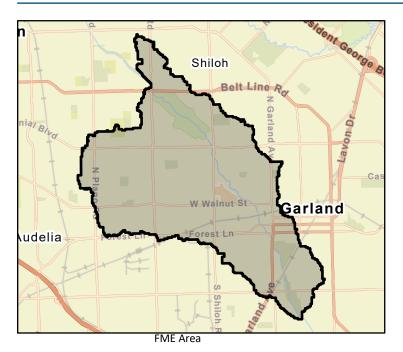
Flood risk type: Riverine? Yes Coastal? No Local? No Playa? No Other? No

Farm/Ranch land impacted (acres) 1 Roadway(s) impacted (length) 7

Number of low water crossings 7 Historical road closures -

## **Estimated Cost and Funding Availability**

Total Cost \$50,000 Amount of Available Funding 5,000 Federal funding availability Yes





Title Mc Adams Ditch Feasibility Study



ID# 031000120

Sponsor (name of entity, not person) 00000013

RFPG recommend? Yes Reason for Recommendation

Action aligns with goals and meets TWDB guidance

#### **Study Details**

Study type Project Planning

Study description Evaluate alternatives for improvements to Mc Adams Ditch (crosses FM 3180 South).

New Hydrologic or Hydraulic model? Yes Emergency Need? No Existing/Anticipated models in near term? Yes

County Chambers Watershed HUC# (if known) 120302030307,120402030106,120402030200

Drainage area (Square miles, est.) 3 Goal(s) 03000029, 03000030

## 100-Year Flood Risk Summary

Population at risk 241 # of structures 106 Critical facilities 0

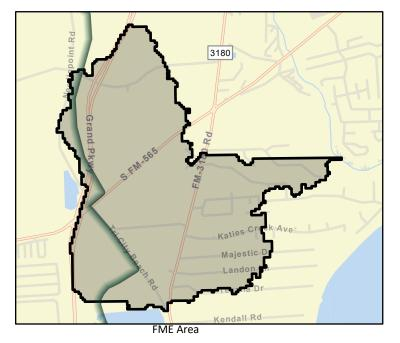
Flood risk type: Riverine? Yes Coastal? No Local? No Playa? No Other? No

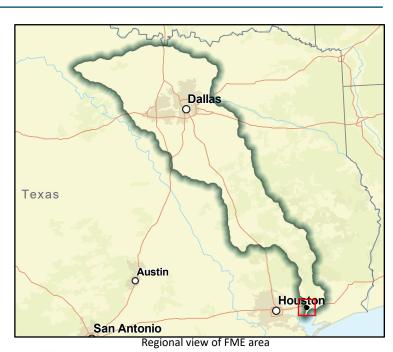
Farm/Ranch land impacted (acres) 551 Roadway(s) impacted (length) 2

Number of low water crossings 0 Historical road closures -

## **Estimated Cost and Funding Availability**

Total Cost \$500,000 Amount of Available Funding 50,000 Federal funding availability Yes





Title Hackberry Gully and Cotton Bayou Shelving Study



ID# 031000122

Sponsor (name of entity, not person) 00000013

RFPG recommend? Yes Reason for Recommendation Action aligns with goals and meets TWDB guidance

#### **Study Details**

Study type **Project Planning** 

Study description Evaluate shelving the entire length of Hackberry Gully and Cotton Bayou from South of I-10 to Cotton Lake; thereby increasing their flow

capacity.

New Hydrologic or Hydraulic model? Yes Existing/Anticipated models in near term? Yes Emergency Need? No

Watershed HUC# (if known) 120402030105,120302030307,120402030106,120402030200,120302030 County Chambers

Drainage area (Square miles, est.) 25 Goal(s) 03000027, 03000028, 03000029, 03000030

## 100-Year Flood Risk Summary

Critical facilities 12 Population at risk 5,159 # of structures 1,037

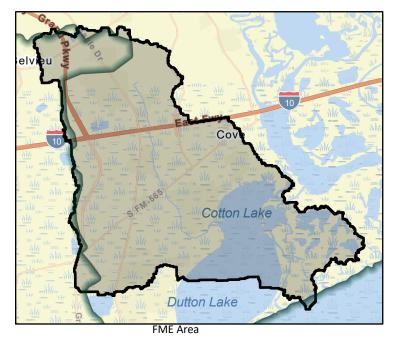
Coastal? No Flood risk type: Riverine? Yes Local? No Playa? No Other? No

Farm/Ranch land impacted (acres) 1,545 Roadway(s) impacted (length) 14

Number of low water crossings Historical road closures

## **Estimated Cost and Funding Availability**

**Total Cost** \$1,250,000 Amount of Available Funding 125,000 Federal funding availability Yes





Title Collin County Retention Structures Rehabilitation Project



ID# 031000123

Sponsor (name of entity, not person) 00000207

RFPG recommend? Yes Reason for Recommendation

Action aligns with goals and meets TWDB guidance

#### **Study Details**

Study type Project Planning

Study description Conduct hazard/vulnerability assessment and inundation study on NRCS flood retention structures and rehabilitate structures found to be

a high hazard.

New Hydrologic or Hydraulic model? Yes Emergency Need? No Existing/Anticipated models in near term? Yes

County Collin Watershed HUC# (if known) 120402030105,120302030307,120402030106,120402030200,120302030

Drainage area (Square miles, est.) 883 Goal(s) 03000009, 03000010, 03000013, 03000014, 03000033, 03000034

#### 100-Year Flood Risk Summary

Population at risk 17,576 # of structures 2,842 Critical facilities 26

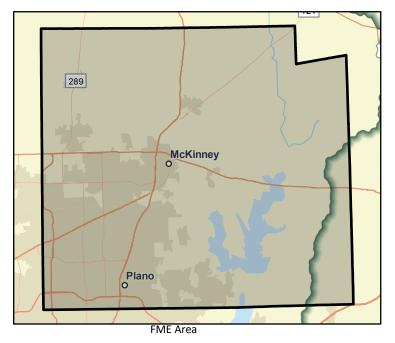
Flood risk type: Riverine? Yes Coastal? No Local? No Playa? No Other? No

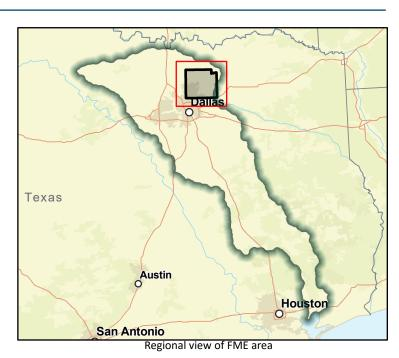
Farm/Ranch land impacted (acres) 34,154 Roadway(s) impacted (length) 146

Number of low water crossings 55 Historical road closures

## **Estimated Cost and Funding Availability**

Total Cost \$500,000 Amount of Available Funding 50,000 Federal funding availability Yes





Title Cooke County Low-Water Crossing Barriers Evaluation



ID# 031000125

Sponsor (name of entity, not person) 00000189

RFPG recommend? Yes Reason for Recommendation

Action aligns with goals and meets TWDB guidance

#### **Study Details**

Study type Project Planning

Study description Evaluate installation of automatic flood crossing barriers at low water crossing to prevent automobiles from driving through high water.

New Hydrologic or Hydraulic model? Yes Emergency Need? No Existing/Anticipated models in near term? Yes

County Cooke Watershed HUC# (if known) 120301060406,120301060403,120301060405

Drainage area (Square miles, est.) 893 Goal(s) 03000003, 03000004

#### 100-Year Flood Risk Summary

Population at risk 2,077 # of structures 1,328 Critical facilities 6

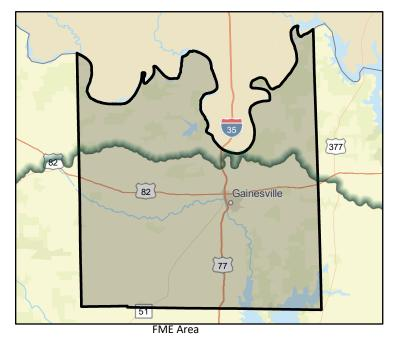
Flood risk type: Riverine? Yes Coastal? No Local? No Playa? No Other? No

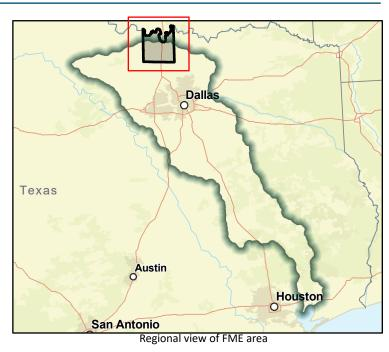
Farm/Ranch land impacted (acres) 40,870 Roadway(s) impacted (length) 81

Number of low water crossings 32 Historical road closures -

## **Estimated Cost and Funding Availability**

Total Cost \$500,000 Amount of Available Funding 50,000 Federal funding availability Yes





Title Wheeler Creek Channelization Study



ID# 031000126

Sponsor (name of entity, not person) 00003204

RFPG recommend? Yes Reason for Recommendation

Action aligns with goals and meets TWDB guidance

#### **Study Details**

Study type Project Planning

Study description Evaluate channelization of Wheeler Creek to reduce flooding in the west side of town.

New Hydrologic or Hydraulic model? Yes Emergency Need? No Existing/Anticipated models in near term? Yes

County Cooke Watershed HUC# (if known) 111302100202,120301030105,120301030301,111302100201,120301030

Drainage area (Square miles, est.) 39 Goal(s) 03000031, 03000032

## 100-Year Flood Risk Summary

Population at risk 665 # of structures 347 Critical facilities 0

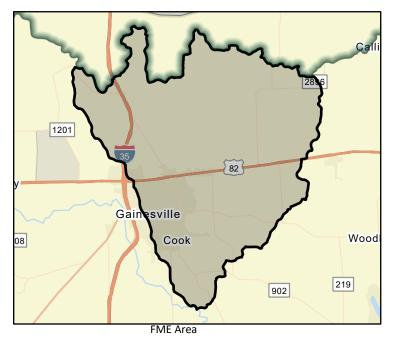
Flood risk type: Riverine? Yes Coastal? No Local? No Playa? No Other? No

Farm/Ranch land impacted (acres) 2,058 Roadway(s) impacted (length) 13

Number of low water crossings 1 Historical road closures -

## **Estimated Cost and Funding Availability**

Total Cost \$125,000 Amount of Available Funding 12,500 Federal funding availability Yes





Title Pecan Creek Channelization Study



ID# 031000127

Sponsor (name of entity, not person) 03003212

RFPG recommend? Yes Reason for Recommendation Action aligns with goals and meets TWDB guidance

#### **Study Details**

Study type **Project Planning** 

Study description Evaluate channelization project for Pecan Creek to reduce flooding.

New Hydrologic or Hydraulic model? Yes Emergency Need? No Existing/Anticipated models in near term? Yes

Watershed HUC# (if known) 120301030402,120301030404,120301030403,120301030405 County Cooke

Drainage area (Square miles, est.) 13 Goal(s) 03000031, 03000032

## 100-Year Flood Risk Summary

Critical facilities 0 Population at risk 2 # of structures 5

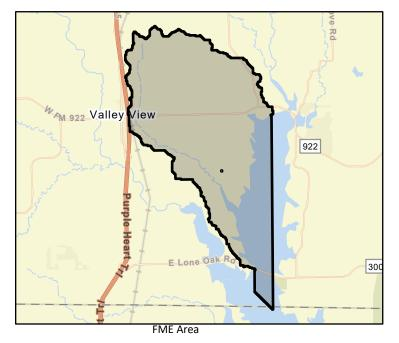
Coastal? No Local? No Flood risk type: Riverine? Yes Playa? No Other? No

Farm/Ranch land impacted (acres) 306 Roadway(s) impacted (length) 2

Number of low water crossings Historical road closures

## **Estimated Cost and Funding Availability**

**Total Cost** \$100,000 Amount of Available Funding 10,000 Federal funding availability Yes





Title Lindsay Waterways Improvements Study



ID# 031000128

Sponsor (name of entity, not person) 00003210

RFPG recommend? Yes Reason for Recommendation

Action aligns with goals and meets TWDB guidance

#### **Study Details**

Study type **Project Planning** 

Study description Identify alternatives to reshape waterways to allow quicker flow in areas that have regular flooding. Construction of Gabion retaining

walls, and widening and/or deepening of the waterway.

New Hydrologic or Hydraulic model? Yes Emergency Need? No Existing/Anticipated models in near term? Yes

Watershed HUC# (if known) 120301030401,120301030403,120301030106,111302010707 County Cooke

Drainage area (Square miles, est.) 15 Goal(s) 03000031, 03000032

#### 100-Year Flood Risk Summary

Critical facilities 0 Population at risk 61 # of structures 46

Coastal? No Local? No Flood risk type: Riverine? Yes Playa? No Other? No

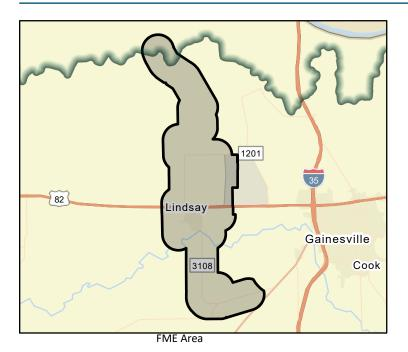
Farm/Ranch land impacted (acres) 1,251 Roadway(s) impacted (length) 2

Number of low water crossings Historical road closures

## **Estimated Cost and Funding Availability**

**Total Cost** \$100,000 Amount of Available Funding 20,000 Federal funding availability Yes

Funding source **Entity Budget/Funds** 





Title O'Neal St Low-Water Crossing Automatic Barrier Study



ID# 031000129

Sponsor (name of entity, not person) 00003204

RFPG recommend? Yes Reason for Recommendation

City split their projects within watersheds. No need for a DMP.

#### **Study Details**

Study type **Project Planning** 

Study description Evaluate installation of an automatic barricade for low-water crossing on O'Neal St.

New Hydrologic or Hydraulic model? Yes Existing/Anticipated models in near term? Yes Emergency Need? No

Watershed HUC# (if known) 120301030105,120301030106 County Cooke

Drainage area (Square miles, est.) 10 Goal(s) 03000003, 03000004

## **100-Year Flood Risk Summary**

Critical facilities 0 Population at risk 556 # of structures 244

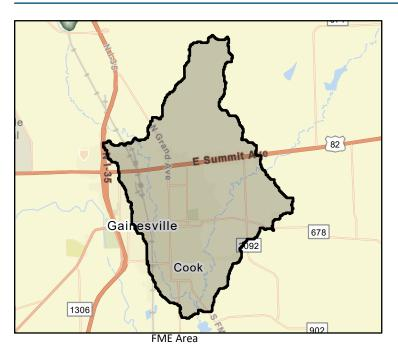
Coastal? No Local? No Flood risk type: Riverine? Yes Playa? No Other? No

Farm/Ranch land impacted (acres) 486 Roadway(s) impacted (length) 8

Number of low water crossings Historical road closures

## **Estimated Cost and Funding Availability**

**Total Cost** \$125,000 Amount of Available Funding 12,500 Federal funding availability Yes





Title Elm Fork Bridge Improvements Assessment



ID# 031000130

Sponsor (name of entity, not person) 00003204

RFPG recommend? Yes Reason for Recommendation

Action aligns with goals and meets TWDB guidance

#### **Study Details**

Study type Project Planning

Study description Assessment to alleviate flooding issues with the Elm Fork bridge on I-35.

New Hydrologic or Hydraulic model? Yes Emergency Need? No Existing/Anticipated models in near term? Yes

County Cooke Watershed HUC# (if known) 120301030105,120301030403,120301030106

Drainage area (Square miles, est.) 7 Goal(s) 03000003, 03000004, 03000031, 03000003

## **100-Year Flood Risk Summary**

Population at risk 348 # of structures 105 Critical facilities 1

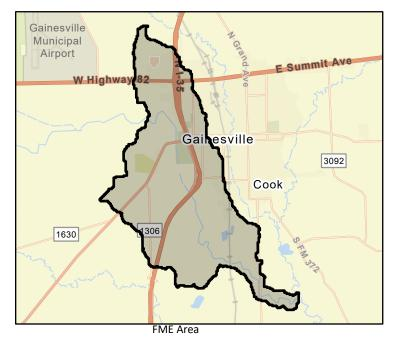
Flood risk type: Riverine? Yes Coastal? No Local? No Playa? No Other? No

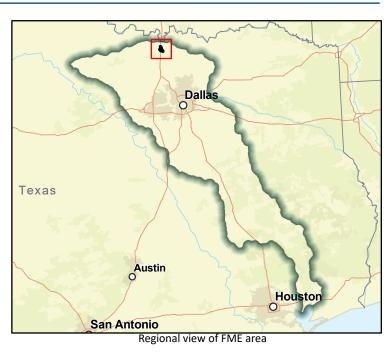
Farm/Ranch land impacted (acres) 1,027 Roadway(s) impacted (length) 4

Number of low water crossings 0 Historical road closures -

## **Estimated Cost and Funding Availability**

Total Cost \$100,000 Amount of Available Funding 10,000 Federal funding availability Yes





Title University Park Storm Water Infrastructure Improvements Study



ID# 031000132

Sponsor (name of entity, not person) 03002850

RFPG recommend? Yes Reason for Recommendation

Action aligns with goals and meets TWDB guidance

#### **Study Details**

Study type Project Planning

Study description Evaluation of storm drain system improvements including new storm sewer inlets, mains, and underground detention system to reduce

flooding in Northeast portion of the City.

New Hydrologic or Hydraulic model? Yes Emergency Need? No Existing/Anticipated models in near term? Yes

County Dallas Watershed HUC# (if known) 120301031007,120301050105,120301050101

Drainage area (Square miles, est.) 4 Goal(s) 03000031, 03000032

#### **100-Year Flood Risk Summary**

Population at risk 76 # of structures 22 Critical facilities 0

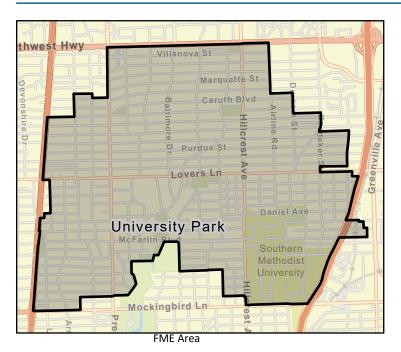
Flood risk type: Riverine? Yes Coastal? No Local? No Playa? No Other? No

Farm/Ranch land impacted (acres) 0 Roadway(s) impacted (length) 0

Number of low water crossings 2 Historical road closures -

## **Estimated Cost and Funding Availability**

Total Cost \$660,000 Amount of Available Funding 66,000 Federal funding availability Yes





Title Exall and Wycliffe Dam Maintenance Protocol for Drainage Systems and Flood Control Structures



ID# 031000133

Sponsor (name of entity, not person) 03003032

RFPG recommend? Yes Reason for Recommendation

Action aligns with goals and meets TWDB guidance

#### **Study Details**

Study type Project Planning

Study description Analyze maintenance protocol for Drainage Systems/Flood Control Structures in and around the Exall and Wycliffe Dams. Conduct study to

determine roadway reconstruction, culvert/bridge construction and associated bank protection and improvements

New Hydrologic or Hydraulic model? Yes Emergency Need? No Existing/Anticipated models in near term? Yes

County Dallas Watershed HUC# (if known) 120301050101

Drainage area (Square miles, est.) 2 Goal(s) 03000033, 03000034

#### **100-Year Flood Risk Summary**

Population at risk 250 # of structures 17 Critical facilities 0

Flood risk type: Riverine? Yes Coastal? No Local? No Playa? No Other? No

Farm/Ranch land impacted (acres) 0 Roadway(s) impacted (length) 2

Number of low water crossings 3 Historical road closures -

## **Estimated Cost and Funding Availability**

Total Cost \$175,000 Amount of Available Funding 17,500 Federal funding availability Yes





Title Farmers Branch Retention Pond Dredging



ID# 031000134

Sponsor (name of entity, not person) 03002561

RFPG recommend? Yes Reason for Recommendation

Action aligns with goals and meets TWDB guidance

#### **Study Details**

Study type Project Planning

Study description Dredge the retention ponds along the creeks within the City.

New Hydrologic or Hydraulic model? Yes Emergency Need? No Existing/Anticipated models in near term? Yes

County Dallas Watershed HUC# (if known) 120301031005,120301031004,120301031007

Drainage area (Square miles, est.) 12 Goal(s) 03000013, 03000014, 03000031, 03000032

## 100-Year Flood Risk Summary

Population at risk 9,710 # of structures 510 Critical facilities 2

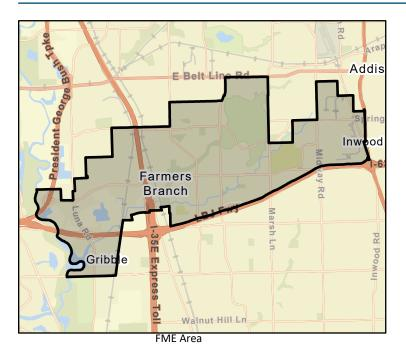
Flood risk type: Riverine? Yes Coastal? No Local? No Playa? No Other? No

Farm/Ranch land impacted (acres) 316 Roadway(s) impacted (length) 24

Number of low water crossings 13 Historical road closures -

## **Estimated Cost and Funding Availability**

Total Cost \$125,000 Amount of Available Funding 12,500 Federal funding availability Yes





Title Ten Mile Creek Channel Expansion Study



ID# 031000135

Sponsor (name of entity, not person) 03002564

RFPG recommend? Yes Reason for Recommendation

Action aligns with goals and meets TWDB guidance

#### **Study Details**

Study type Project Planning

Study description Study to improve and increase the capacity of storm water system by expanding the Ten Mile Creek downstream channel to prevent

flooding in flood prone areas to include structural stormwater management projects

New Hydrologic or Hydraulic model? Yes Emergency Need? No Existing/Anticipated models in near term? Yes

County Dallas Watershed HUC# (if known) 120301020603,120301050107,120301050301,120301020606,120301050

Drainage area (Square miles, est.) 77 Goal(s) 03000031, 03000032

## 100-Year Flood Risk Summary

Population at risk 9,136 # of structures 1,268 Critical facilities 9

Flood risk type: Riverine? Yes Coastal? No Local? No Playa? No Other? No

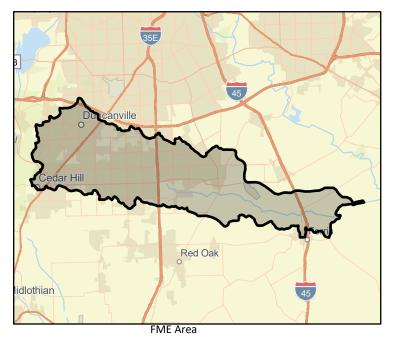
Farm/Ranch land impacted (acres) 2,246 Roadway(s) impacted (length) 40

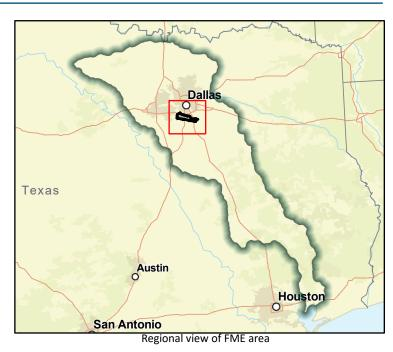
Number of low water crossings 33 Historical road closures -

## **Estimated Cost and Funding Availability**

Total Cost \$500,000 Amount of Available Funding 100,000 Federal funding availability Yes

Funding source Dedicated Revenue Incl. Fees





Title Hunterwood Stream Stabilization Project



ID# 031000136

Sponsor (name of entity, not person) 03003357

RFPG recommend? Yes Reason for Recommendation

Action aligns with goals and meets TWDB guidance

#### **Study Details**

Study type Project Planning

Study description Installation and maintenance of gabion walls to mitigate stream bank erosion during extreme flood events

New Hydrologic or Hydraulic model? Yes Emergency Need? No Existing/Anticipated models in near term? Yes

County Dallas Watershed HUC# (if known) 120301040307,120301031006,120301031004,120301020703

Drainage area (Square miles, est.) 10 Goal(s) 03000031, 03000032, 03000033, 03000034

## **100-Year Flood Risk Summary**

Population at risk 67 # of structures 20 Critical facilities 0

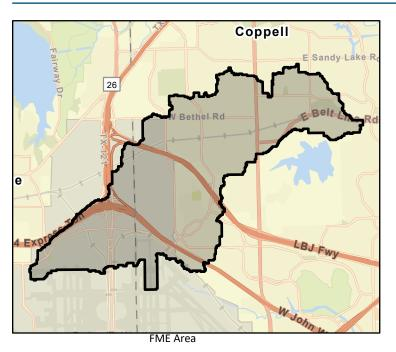
Flood risk type: Riverine? Yes Coastal? No Local? No Playa? No Other? No

Farm/Ranch land impacted (acres) 26 Roadway(s) impacted (length) 1

Number of low water crossings 0 Historical road closures -

## **Estimated Cost and Funding Availability**

Total Cost \$100,000 Amount of Available Funding 10,000 Federal funding availability Yes





Title Carrollton Flood Warning Barrier System Study



ID# 031000137

Sponsor (name of entity, not person) 03003353

RFPG recommend? Yes Reason for Recommendation

Action aligns with goals and meets TWDB guidance

#### **Study Details**

Study type Project Planning

Study description Procure and install flood warning barrier system to prevent motorists from driving into flooded areas.

New Hydrologic or Hydraulic model? Yes Emergency Need? No Existing/Anticipated models in near term? Yes

County Dallas, Denton Watershed HUC# (if known) 120301040307,120301031002,120301031005,120301031004,120301031

Drainage area (Square miles, est.) 37 Goal(s) 03000003, 03000004

#### 100-Year Flood Risk Summary

Population at risk 15,723 # of structures 1,068 Critical facilities 18

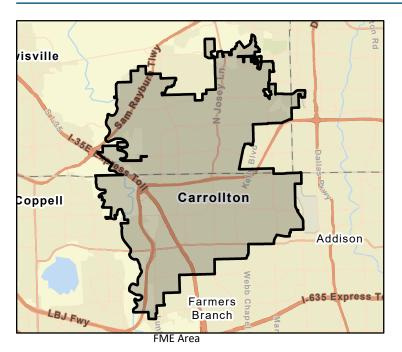
Flood risk type: Riverine? Yes Coastal? No Local? No Playa? No Other? No

Farm/Ranch land impacted (acres) 617 Roadway(s) impacted (length) 48

Number of low water crossings 19 Historical road closures -

## **Estimated Cost and Funding Availability**

Total Cost \$300,000 Amount of Available Funding 30,000 Federal funding availability Yes





Title Westside Drive Drainage System and Street Reconstruct Study



ID# 031000138

Sponsor (name of entity, not person) 03003032

RFPG recommend? Yes Reason for Recommendation

Action aligns with goals and meets TWDB guidance

#### **Study Details**

Study type Project Planning

Study description Study to reconstruct Drainage System and Street in the 4500-4700 blocks of Westside Drive

New Hydrologic or Hydraulic model? Yes Emergency Need? No Existing/Anticipated models in near term? Yes

County Dallas Watershed HUC# (if known) 120301031007,120301050101

Drainage area (Square miles, est.) 2 Goal(s) 03000031, 03000032

## **100-Year Flood Risk Summary**

Population at risk 5 # of structures 4 Critical facilities 1

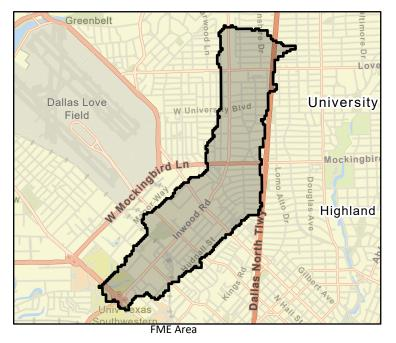
Flood risk type: Riverine? Yes Coastal? No Local? No Playa? No Other? No

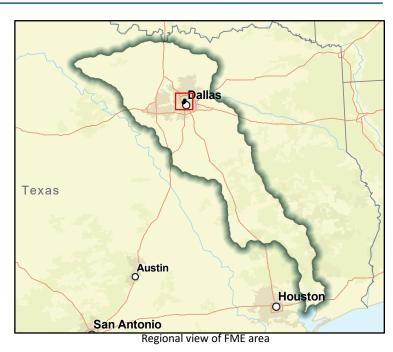
Farm/Ranch land impacted (acres) 0 Roadway(s) impacted (length) 0

Number of low water crossings 0 Historical road closures -

## **Estimated Cost and Funding Availability**

Total Cost \$700,000 Amount of Available Funding 70,000 Federal funding availability Yes





Title Garner Rd, Chiesa Rd, and Wayne Way Storm Drain System Improvements



ID# 031000139

Sponsor (name of entity, not person) 03002822

RFPG recommend? Yes Reason for Recommendation

City split their projects within watersheds. No need for a DMP.

#### **Study Details**

Study type Project Planning

Study description Evaluation of storm drain system redirection and improvements at Garner Rd, Chiesa Rd, and Wayne Way

New Hydrologic or Hydraulic model? Yes Emergency Need? No Existing/Anticipated models in near term? Yes

County Dallas Watershed HUC# (if known) 120301060409,120301060402,120301060408,120301060501,120301060

Drainage area (Square miles, est.) 10 Goal(s) 03000031, 03000032

## **100-Year Flood Risk Summary**

Population at risk 20 # of structures 13 Critical facilities 0

Flood risk type: Riverine? Yes Coastal? No Local? No Playa? No Other? No

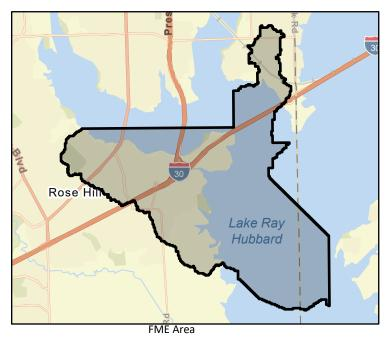
Farm/Ranch land impacted (acres) 20 Roadway(s) impacted (length) 4

Number of low water crossings 0 Historical road closures -

## **Estimated Cost and Funding Availability**

Total Cost \$1,100,000 Amount of Available Funding 110,000 Federal funding availability Yes

Funding source Local





Title Cooks Creek Drainage Infrastructure Improvements



ID# 031000140

Sponsor (name of entity, not person) 03002561

RFPG recommend? Yes Reason for Recommendation

Action aligns with goals and meets TWDB guidance

#### **Study Details**

Study type Project Planning

Study description Evaluation of improvements to drainage infrastructure along Cooks Creek between Bee St and Spring Valley.

New Hydrologic or Hydraulic model? Yes Emergency Need? No Existing/Anticipated models in near term? Yes

County Dallas Watershed HUC# (if known) 120301031005,120301031004

Drainage area (Square miles, est.) 6 Goal(s) 03000031, 03000032

## **100-Year Flood Risk Summary**

Population at risk 13,436 # of structures 216 Critical facilities 6

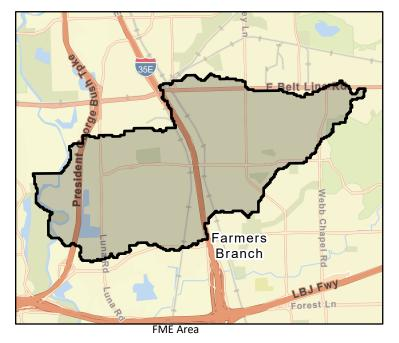
Flood risk type: Riverine? Yes Coastal? No Local? No Playa? No Other? No

Farm/Ranch land impacted (acres) 129 Roadway(s) impacted (length) 22

Number of low water crossings 5 Historical road closures

## **Estimated Cost and Funding Availability**

Total Cost \$2,000,000 Amount of Available Funding 200,000 Federal funding availability Yes





Title Carrollton Drainage Upgrades



ID# 031000141

Sponsor (name of entity, not person) 03003353

RFPG recommend? Yes Reason for Recommendation

Action aligns with goals and meets TWDB guidance

#### **Study Details**

Study type Project Planning

Study description Evaluate upgrades to drainage and targeted regrading of streets and properties. Add additional drains and supporting infrastructure in

older neighborhoods to increase offloading of flash flood waters.

New Hydrologic or Hydraulic model? Yes Emergency Need? No Existing/Anticipated models in near term? Yes

County Dallas, Denton Watershed HUC# (if known) 120301040307,120301031002,120301031005,120301031004,120301031

Drainage area (Square miles, est.) 37 Goal(s) 03000031, 03000032

#### 100-Year Flood Risk Summary

Population at risk 15,723 # of structures 1,068 Critical facilities 18

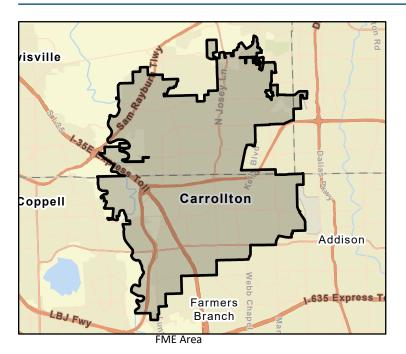
Flood risk type: Riverine? Yes Coastal? No Local? No Playa? No Other? No

Farm/Ranch land impacted (acres) 617 Roadway(s) impacted (length) 48

Number of low water crossings 19 Historical road closures

## **Estimated Cost and Funding Availability**

Total Cost \$1,000,000 Amount of Available Funding 100,000 Federal funding availability Yes





Title Little Elm Drainage Improvements



ID# 031000142

Sponsor (name of entity, not person) 03003350

RFPG recommend? Yes Reason for Recommendation Action aligns with goals and meets TWDB guidance

#### **Study Details**

Study type **Project Planning** 

Study description Evaluate drainage improvements to mitigate future flash and lake flooding problems.

New Hydrologic or Hydraulic model? Yes Existing/Anticipated models in near term? Yes Emergency Need? No Watershed HUC# (if known) 120301030905,120301030705,120301030904,120301030906,120301030 County Denton

Drainage area (Square miles, est.) 22 Goal(s) 03000031, 03000032

## **100-Year Flood Risk Summary**

Critical facilities 14 Population at risk 282 # of structures 71

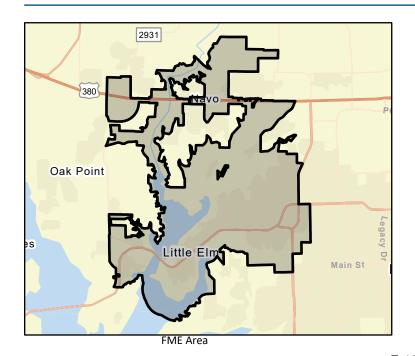
Coastal? No Local? No Flood risk type: Riverine? Yes Playa? No Other? No

Farm/Ranch land impacted (acres) 788 Roadway(s) impacted (length) 6

Number of low water crossings Historical road closures

## **Estimated Cost and Funding Availability**

**Total Cost** \$1,000,000 Amount of Available Funding 100,000 Federal funding availability Yes





Title Shady Shores Rd Elevation Study



ID# 031000143

Sponsor (name of entity, not person) 03003359

RFPG recommend? Yes Reason for Recommendation

Action aligns with goals and meets TWDB guidance

#### **Study Details**

Study type Project Planning

Study description Evaluate alternatives to elevate Shady Shores Rd to reduce future loss due to flooding

New Hydrologic or Hydraulic model? Yes Emergency Need? No Existing/Anticipated models in near term? Yes

County Denton Watershed HUC# (if known) 120301030906,120301030902,120301030804,120301030805

Drainage area (Square miles, est.) 17 Goal(s) 03000003, 03000004, 03000031, 03000003

## 100-Year Flood Risk Summary

Population at risk 583 # of structures 206 Critical facilities 5

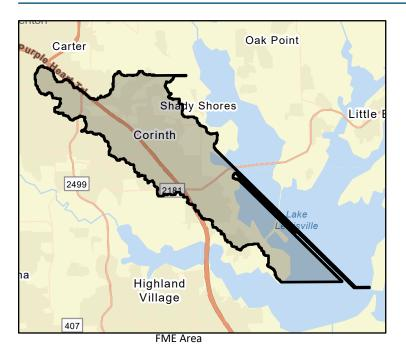
Flood risk type: Riverine? Yes Coastal? No Local? No Playa? No Other? No

Farm/Ranch land impacted (acres) 218 Roadway(s) impacted (length) 12

Number of low water crossings 4 Historical road closures -

## **Estimated Cost and Funding Availability**

Total Cost \$250,000 Amount of Available Funding 25,000 Federal funding availability Yes





Title Sanger Creek Waterways Reconstruction Study

REGIONAL FLOOD PLANNING GROUP

ID# 031000144

Sponsor (name of entity, not person) 03003348

RFPG recommend? Yes Reason for Recommendation

Action aligns with goals and meets TWDB guidance

#### **Study Details**

Study type Project Planning

Study description Evaluate alternatives to reconstruct creek waterways to correct drainage issues

New Hydrologic or Hydraulic model? Yes Emergency Need? No Existing/Anticipated models in near term? Yes

County Denton Watershed HUC# (if known) 120301030604,120301030602,120301030603,120301030405

Drainage area (Square miles, est.) 12 Goal(s) 03000031, 03000032

### **100-Year Flood Risk Summary**

Population at risk 153 # of structures 41 Critical facilities 0

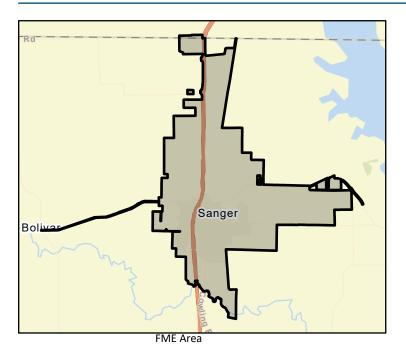
Flood risk type: Riverine? Yes Coastal? No Local? No Playa? No Other? No

Farm/Ranch land impacted (acres) 921 Roadway(s) impacted (length) 4

Number of low water crossings 0 Historical road closures -

## **Estimated Cost and Funding Availability**

Total Cost \$600,000 Amount of Available Funding 60,000 Federal funding availability Yes





Title CR 1400 drainage study



ID# 031000145

Sponsor (name of entity, not person) 03002905

RFPG recommend? Yes Reason for Recommendation Action aligns with goals and meets TWDB guidance

#### **Study Details**

Study type **Project Planning** 

Study description Evaluate widening road and installing box drains where necessary.

New Hydrologic or Hydraulic model? Yes Existing/Anticipated models in near term? Yes Emergency Need? No

Watershed HUC# (if known) 120301070311,120301070312,120301070309 County Henderson

Drainage area (Square miles, est.) 2 Goal(s) 03000003, 03000004, 03000031, 03000032

### **100-Year Flood Risk Summary**

Critical facilities 1 Population at risk 284 # of structures 30

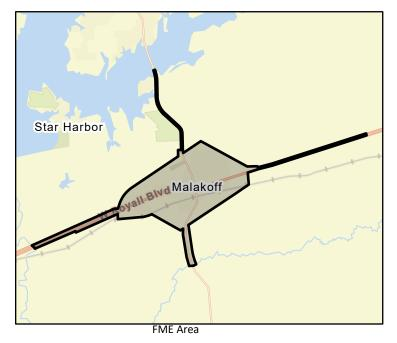
Coastal? No Local? No Flood risk type: Riverine? Yes Playa? No Other? No

Farm/Ranch land impacted (acres) 43 Roadway(s) impacted (length) 2

Number of low water crossings Historical road closures

### **Estimated Cost and Funding Availability**

**Total Cost** \$500,000 Amount of Available Funding 50,000 Federal funding availability Yes





Title Malone Bridge Improvements



ID# 031000146

Sponsor (name of entity, not person) 03003367

RFPG recommend? Yes Reason for Recommendation Action aligns with goals and meets TWDB guidance

#### **Study Details**

Study type **Project Planning** 

Study description Evaluate alternatives to elevate roadways in flood-prone areas through bridge improvements

New Hydrologic or Hydraulic model? Yes Existing/Anticipated models in near term? Yes Emergency Need? No

County Hill Watershed HUC# (if known) 120301080108,120301080106

Drainage area (Square miles, est.) 0 Goal(s) 03000003, 03000004, 03000031, 03000032

### **100-Year Flood Risk Summary**

Critical facilities 0 Population at risk 0 # of structures 0

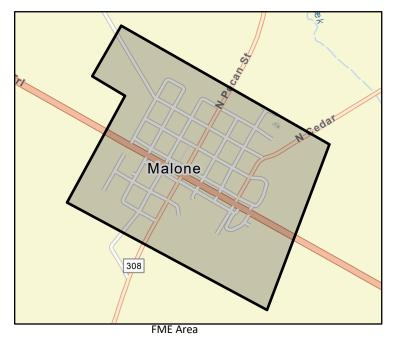
Coastal? No Local? No Flood risk type: Riverine? Yes Playa? No Other? No

Farm/Ranch land impacted (acres) 0 Roadway(s) impacted (length) 0

Number of low water crossings Historical road closures

### **Estimated Cost and Funding Availability**

**Total Cost** \$275,000 Amount of Available Funding 27,500 Federal funding availability Yes





Title FM 2114 Automated Flood Gate Feasibility Assessment



ID# 031000147

Sponsor (name of entity, not person) 03002609

RFPG recommend? Yes Reason for Recommendation

Action aligns with goals and meets TWDB guidance

#### **Study Details**

Study type Project Planning

Study description Evaluate installation of an automated flood gate that prevents traffic flow on FM 2114 within the flood-prone area during flooding events.

New Hydrologic or Hydraulic model? Yes Emergency Need? No Existing/Anticipated models in near term? Yes

County Hill Watershed HUC# (if known) 120301080106,120602020701,120301080107

Drainage area (Square miles, est.) 9 Goal(s) 03000003, 03000004

### **100-Year Flood Risk Summary**

Population at risk 0 # of structures 3 Critical facilities 0

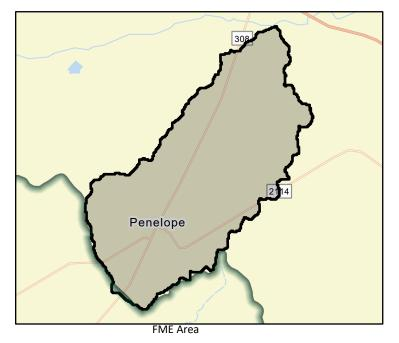
Flood risk type: Riverine? Yes Coastal? No Local? No Playa? No Other? No

Farm/Ranch land impacted (acres) 939 Roadway(s) impacted (length) 1

Number of low water crossings 0 Historical road closures -

### **Estimated Cost and Funding Availability**

Total Cost \$30,000 Amount of Available Funding 3,000 Federal funding availability Yes





Title Houston County dike for critical facilities



ID# 031000148

Sponsor (name of entity, not person) 00000128

RFPG recommend? Yes Reason for Recommendation

Action aligns with goals and meets TWDB guidance

#### **Study Details**

Study type **Project Planning** 

Study description Evaluate alternatives to build earthen dike to elevate emergency vehicle access road to critical facilities to provide protection to 500-year

flood level

New Hydrologic or Hydraulic model? Yes Emergency Need? No Existing/Anticipated models in near term? Yes

Watershed HUC# (if known) 120301080106,120602020701,120301080107 County Houston

Drainage area (Square miles, est.) 1.232 Goal(s) 03000003, 03000004, 03000011, 03000012, 03000019, 03000020

### 100-Year Flood Risk Summary

Critical facilities 5 Population at risk 36 # of structures 21

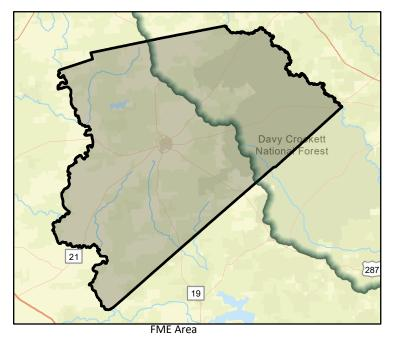
Coastal? No Local? No Flood risk type: Riverine? Yes Playa? No Other? No

Farm/Ranch land impacted (acres) 46,988 Roadway(s) impacted (length) 110

Number of low water crossings Historical road closures

### **Estimated Cost and Funding Availability**

**Total Cost** \$500,000 Amount of Available Funding 50,000 Federal funding availability Yes





Title Grapeland Critical Facilities Floodproofing Assessment



ID# 031000149

Sponsor (name of entity, not person) 00002527

RFPG recommend? Yes Reason for Recommendation City split their projects within watersheds. No need for a DMP.

#### **Study Details**

Study type **Project Planning** 

Study description Assess flood proofing critical facilities to the 500-year flood that are located in flood-prone areas of the city in Region 3

New Hydrologic or Hydraulic model? Yes Existing/Anticipated models in near term? Yes Emergency Need? No

120200010701,120302010702,120302010703 County Houston Watershed HUC# (if known)

Drainage area (Square miles, est.) 1 Goal(s) 03000011, 03000012, 03000019, 03000020

### **100-Year Flood Risk Summary**

Critical facilities 0 Population at risk 8 # of structures 14

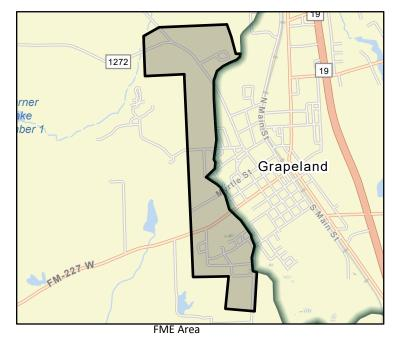
Coastal? No Local? No Flood risk type: Riverine? Yes Playa? No Other? No

Farm/Ranch land impacted (acres) 3 Roadway(s) impacted (length) 0

Number of low water crossings Historical road closures

### **Estimated Cost and Funding Availability**

**Total Cost** \$150,000 Amount of Available Funding 15,000 Federal funding availability Yes





Title Jack County WWTP and Lift Station Flood-Proofing.



ID# 031000150

Sponsor (name of entity, not person) 00000253

RFPG recommend? Yes Reason for Recommendation

Action aligns with goals and meets TWDB guidance

#### **Study Details**

Study type **Project Planning** 

Study description Evaluate alternatives to flood-proof sewage treatment plans in flood hazard / low-lying areas. Raise electrical components of sewage lift

stations above the BFE.

New Hydrologic or Hydraulic model? Yes Existing/Anticipated models in near term? Yes Emergency Need? No

Watershed HUC# (if known) 120200010701,120302010702,120302010703 County Jack

Drainage area (Square miles, est.) 917 Goal(s) 03000019, 03000020

#### 100-Year Flood Risk Summary

Critical facilities 0 Population at risk 230 # of structures 265

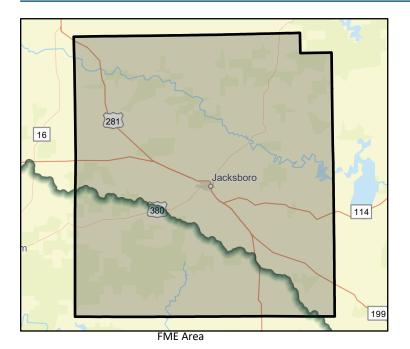
Coastal? No Local? No Flood risk type: Riverine? Yes Playa? No Other? No

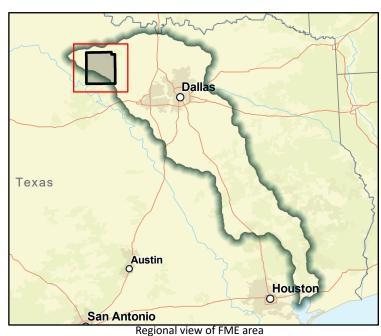
Farm/Ranch land impacted (acres) 32,106 Roadway(s) impacted (length) 55

Number of low water crossings Historical road closures

### **Estimated Cost and Funding Availability**

**Total Cost** \$250,000 Amount of Available Funding 25,000 Federal funding availability Yes





Title County Rd 125 Automatic Warning Barricade Installation



ID# 031000151

Sponsor (name of entity, not person) 00000108

RFPG recommend? Yes Reason for Recommendation

Action aligns with goals and meets TWDB guidance

#### **Study Details**

Study type Project Planning

Study description Evaluate alternatives to install automatic warning barricades at County Rd 125 low-water crossing

New Hydrologic or Hydraulic model? Yes Emergency Need? No Existing/Anticipated models in near term? Yes

County Kaufman Watershed HUC# (if known) 120301070205,120301070202,120301070201,120301070106,120301070

Drainage area (Square miles, est.) 23 Goal(s) 03000003, 03000004

**100-Year Flood Risk Summary** 

Population at risk 56 # of structures 76 Critical facilities 0

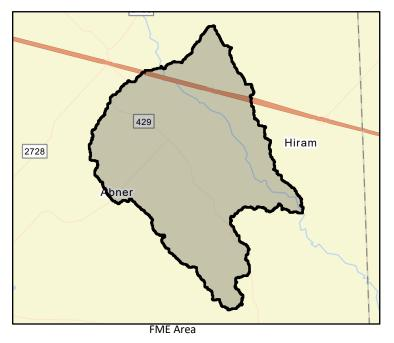
Flood risk type: Riverine? Yes Coastal? No Local? No Playa? No Other? No

Farm/Ranch land impacted (acres) 1,409 Roadway(s) impacted (length) 1

Number of low water crossings 0 Historical road closures -

### **Estimated Cost and Funding Availability**

Total Cost \$50,000 Amount of Available Funding 5,000 Federal funding availability Yes





Title City of Liberty WWTP Levee Study



ID# 031000152

Sponsor (name of entity, not person) 03002645

RFPG recommend? Yes Reason for Recommendation Action aligns with goals and meets TWDB guidance

#### **Study Details**

Study type **Project Planning** 

Study description Study to evaluate constructing levee floodwall around waste water treatment plant

New Hydrologic or Hydraulic model? Yes Existing/Anticipated models in near term? Yes Emergency Need? No Watershed HUC# (if known) 120302030203,120302030301,120302030305,120302030302,120302030 County Liberty

Drainage area (Square miles, est.) 42 Goal(s) 03000019, 03000020

#### 100-Year Flood Risk Summary

# of structures 493 Critical facilities 28 Population at risk 1,105

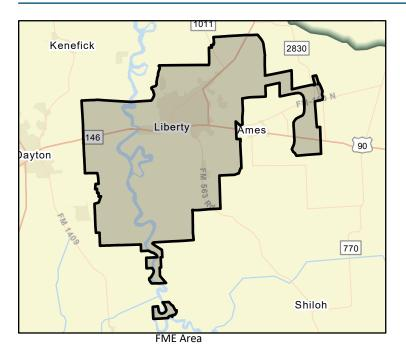
Coastal? No Local? No Flood risk type: Riverine? Yes Playa? No Other? No

Farm/Ranch land impacted (acres) 3,323 Roadway(s) impacted (length) 34

Number of low water crossings Historical road closures

### **Estimated Cost and Funding Availability**

**Total Cost** \$80,000 Amount of Available Funding 8,000 Federal funding availability Yes





Title Liberty County Re-canalization



ID# 031000153

Sponsor (name of entity, not person) 00000033

RFPG recommend? Yes Reason for Recommendation

Action aligns with goals and meets TWDB guidance

#### **Study Details**

Study type Project Planning

Study description Evaluate alternatives to dechannelize existing feeder creeks that flow from north to south and improve drainage for storm water runoff

New Hydrologic or Hydraulic model? Yes Emergency Need? No Existing/Anticipated models in near term? Yes

County Liberty Watershed HUC# (if known) 120301020606,120301020607,120301020702

Drainage area (Square miles, est.) 1,169 Goal(s) 03000029, 03000030

### 100-Year Flood Risk Summary

Population at risk 12,221 # of structures 8,682 Critical facilities 87

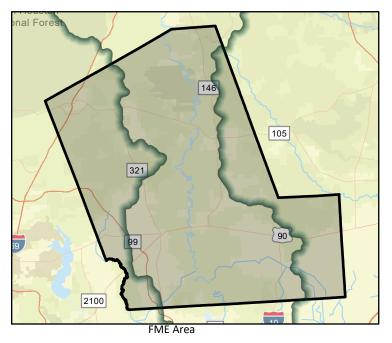
Flood risk type: Riverine? Yes Coastal? No Local? No Playa? No Other? No

Farm/Ranch land impacted (acres) 71,162 Roadway(s) impacted (length) 257

Number of low water crossings 6 Historical road closures -

### **Estimated Cost and Funding Availability**

Total Cost \$500,000 Amount of Available Funding 50,000 Federal funding availability Yes





**Title Liberty County Culverts Upgrades** 



ID# 031000154

Sponsor (name of entity, not person) 00000033

RFPG recommend? Yes Reason for Recommendation Action aligns with goals and meets TWDB guidance

### **Study Details**

Study type **Project Planning** 

Study description Evaluate alternatives to reduce flooding by increasing size of culverts to 24 inches on County Rd 2361, 2362, 2363, and 2364 and CR 2358

New Hydrologic or Hydraulic model? Yes Existing/Anticipated models in near term? Yes Emergency Need? No

120302030109 County Liberty Watershed HUC# (if known)

Drainage area (Square miles, est.) 4 Goal(s) 03000003, 03000004, 03000029, 03000030

### **100-Year Flood Risk Summary**

Critical facilities 0 Population at risk 0 # of structures 0

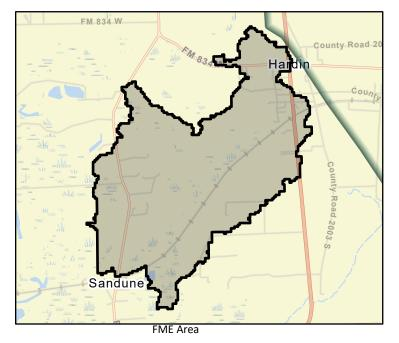
Coastal? No Local? No Flood risk type: Riverine? Yes Playa? No Other? No

Farm/Ranch land impacted (acres) 287 Roadway(s) impacted (length) 0

Number of low water crossings Historical road closures

### **Estimated Cost and Funding Availability**

**Total Cost** \$100,000 Amount of Available Funding 10,000 Federal funding availability Yes





Title County Rd 2331 Re-Routing



ID# 031000155

Sponsor (name of entity, not person) 03002613

RFPG recommend? Yes Reason for Recommendation

Action aligns with goals and meets TWDB guidance

### **Study Details**

Study type Project Planning

Study description Evaluate alternatives to re-route County Rd 2331 to area not prone to flooding

New Hydrologic or Hydraulic model? Yes Emergency Need? No Existing/Anticipated models in near term? Yes

County Liberty Watershed HUC# (if known) 120302030301,120302030109,120302030108

Drainage area (Square miles, est.) 6 Goal(s) 03000013, 03000014, 03000031, 03000032

### **100-Year Flood Risk Summary**

Population at risk 4 # of structures 15 Critical facilities 0

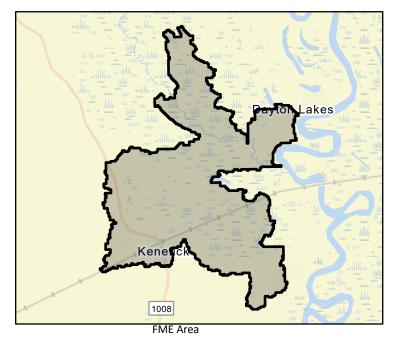
Flood risk type: Riverine? Yes Coastal? No Local? No Playa? No Other? No

Farm/Ranch land impacted (acres) 176 Roadway(s) impacted (length) 4

Number of low water crossings 0 Historical road closures -

### **Estimated Cost and Funding Availability**

Total Cost \$100,000 Amount of Available Funding 10,000 Federal funding availability Yes





Title Polk County Road and Drainage Improvements



ID# 031000157

Sponsor (name of entity, not person) 00000058

RFPG recommend? Yes Reason for Recommendation

Action aligns with goals and meets TWDB guidance

#### **Study Details**

Study type Project Planning

Study description Evaluate road elevation and drainage improvements.

New Hydrologic or Hydraulic model? Yes Emergency Need? No Existing/Anticipated models in near term? Yes

County Polk Watershed HUC# (if known) 120301030604,120301030602,120301030603,120301030405

Drainage area (Square miles, est.) 1,106 Goal(s) 03000003, 03000004, 03000029, 03000030

### 100-Year Flood Risk Summary

Population at risk 5,167 # of structures 3,485 Critical facilities 31

Flood risk type: Riverine? Yes Coastal? No Local? No Playa? No Other? No

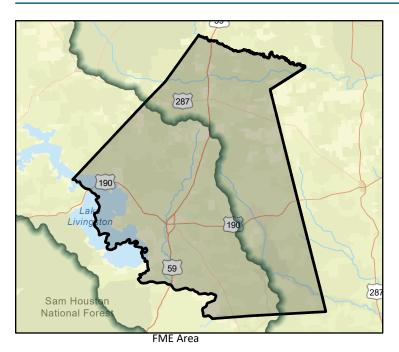
Farm/Ranch land impacted (acres) 15,994 Roadway(s) impacted (length) 92

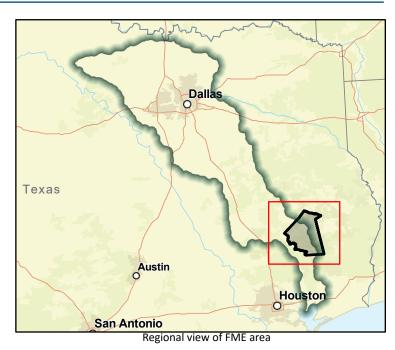
Number of low water crossings 3 Historical road closures -

### **Estimated Cost and Funding Availability**

Total Cost \$500,000 Amount of Available Funding 100,000 Federal funding availability Yes

Funding source General Revenue





Title Seven Oaks Drainage Ditches



ID# 031000158

Sponsor (name of entity, not person) 03003430

RFPG recommend? Yes Reason for Recommendation

Action aligns with goals and meets TWDB guidance

#### **Study Details**

Study type Project Planning

Study description Evaluate drainage ditch along city streets Camp Rd, Pickens Loop, Franklin Rd, Austin Street, and Hunt Street

New Hydrologic or Hydraulic model? Yes Emergency Need? No Existing/Anticipated models in near term? Yes

County Polk Watershed HUC# (if known) 120302021003,120200060101,120302021001

Drainage area (Square miles, est.) 8 Goal(s) 03000031, 03000032

### **100-Year Flood Risk Summary**

Population at risk 10 # of structures 6 Critical facilities 0

Flood risk type: Riverine? Yes Coastal? No Local? No Playa? No Other? No

Farm/Ranch land impacted (acres) 552 Roadway(s) impacted (length) 1

Number of low water crossings 0 Historical road closures -

### **Estimated Cost and Funding Availability**

Total Cost \$100,000 Amount of Available Funding 10,000 Federal funding availability Yes



