Title City of Maypearl DMP



ID# 031000057

Sponsor (name of entity, not person) Maypearl

...

RFPG recommend? Yes Reason for Recommendation

Action aligns with goals and meets TWDB guidance

Study Details

Study type Watershed Planning

Study description Evaluate City and identify future projects.

New Hydrologic or Hydraulic model? Yes Emergency Need? No Existing/Anticipated models in near term? Yes

County Ellis Watershed HUC# (if known) 120301090201,120301090104,120301090108,120301090105

Drainage area (Square miles, est.) 1 Goal(s) 03000007, 03000008, 03000009, 03000010

100-Year Flood Risk Summary

Population at risk 51 # of structures 41 Critical facilities 3

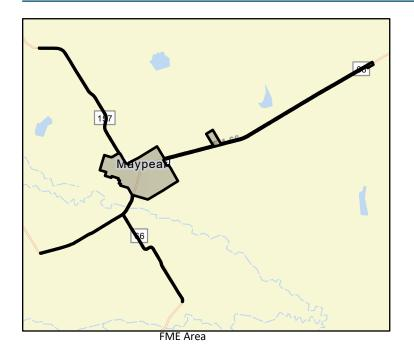
Flood risk type: Riverine? Yes Coastal? No Local? No Playa? No Other? No

Farm/Ranch land impacted (acres) 67 Roadway(s) impacted (length) 2

Number of low water crossings 0 Historical road closures -

Estimated Cost and Funding Availability

Total Cost \$250,000 Amount of Available Funding 0 Federal funding availability Yes





Title City of Dayton DMP

REGIONAL FLOOD PLANNING GROUP

ID# 031000058

Sponsor (name of entity, not person) Dayton

RFPG recommend? Yes Reason for Recommendation

Action aligns with goals and meets TWDB guidance

Study Details

Study type Watershed Planning

Study description Evaluate City and identify future projects.

New Hydrologic or Hydraulic model? Yes Emergency Need? No Existing/Anticipated models in near term? Yes

County Liberty Watershed HUC# (if known) 120302030301,1203020300302,120402030103,120302030108,120402030

Drainage area (Square miles, est.) 21 Goal(s) 03000007, 03000008, 03000009, 03000010

100-Year Flood Risk Summary

Population at risk 2,181 # of structures 727 Critical facilities 18

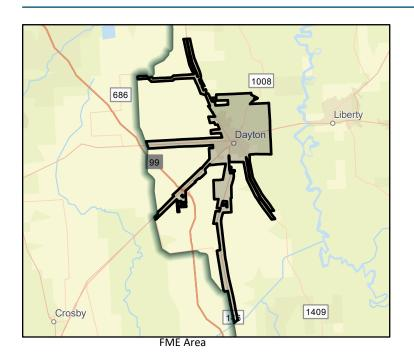
Flood risk type: Riverine? Yes Coastal? No Local? No Playa? No Other? No

Farm/Ranch land impacted (acres) 1,732 Roadway(s) impacted (length) 18

Number of low water crossings 0 Historical road closures -

Estimated Cost and Funding Availability

Total Cost \$250,000 Amount of Available Funding 25,000 Federal funding availability Yes





Title City of Denton DMP

REGIONAL FLOOD PLANNING GROUP

ID# 031000059

Sponsor (name of entity, not person) Denton

RFPG recommend? Yes Reason for Recommendation

Action aligns with goals and meets TWDB guidance

Study Details

Study type Watershed Planning

Study description Evaluate City and identify future projects.

New Hydrologic or Hydraulic model? Yes Emergency Need? No Existing/Anticipated models in near term? Yes

County Denton Watershed HUC# (if known) 120301030803,120301030604,120301030801,120301030406,120301030

Drainage area (Square miles, est.) 97 Goal(s) 03000007, 03000008, 03000009, 03000010

100-Year Flood Risk Summary

Population at risk 2,088 # of structures 935 Critical facilities 9

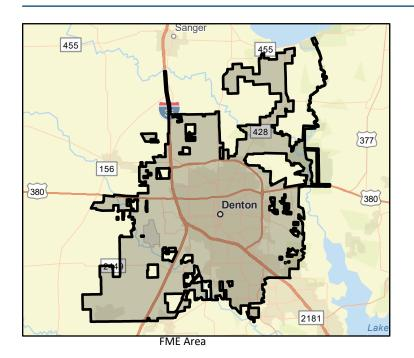
Flood risk type: Riverine? Yes Coastal? No Local? No Playa? No Other? No

Farm/Ranch land impacted (acres) 3,800 Roadway(s) impacted (length) 34

Number of low water crossings 39 Historical road closures -

Estimated Cost and Funding Availability

Total Cost \$1,000,000 Amount of Available Funding 100,000 Federal funding availability Yes





Title City of Madisonville DMP

REGIONAL FLOOD PLANNING GROUP

ID# 031000060

Sponsor (name of entity, not person) Madisonville

RFPG recommend? Yes Reason for Recommendation

Action aligns with goals and meets TWDB guidance

Study Details

Study type Watershed Planning

Study description Evaluate City and identify future projects.

New Hydrologic or Hydraulic model? Yes Emergency Need? No Existing/Anticipated models in near term? Yes

County Madison Watershed HUC# (if known) 120302020506,120302020408

Drainage area (Square miles, est.) 5 Goal(s) 03000007, 03000008, 03000009, 03000010

100-Year Flood Risk Summary

Population at risk 24 # of structures 14 Critical facilities 3

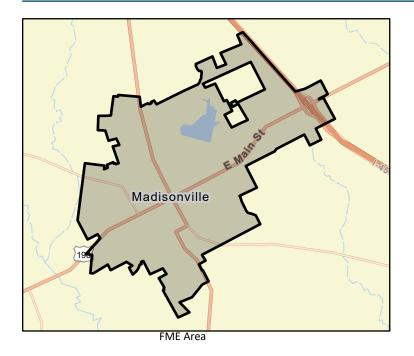
Flood risk type: Riverine? Yes Coastal? No Local? No Playa? No Other? No

Farm/Ranch land impacted (acres) 108 Roadway(s) impacted (length) 2

Number of low water crossings 0 Historical road closures -

Estimated Cost and Funding Availability

Total Cost \$250,000 Amount of Available Funding 25,000 Federal funding availability Yes





Title City of Rockwall DMP



ID# 031000061

Sponsor (name of entity, not person) Rockwall

RFPG recommend? Yes Reason for Recommendation

Action aligns with goals and meets TWDB guidance

Study Details

Study type Watershed Planning

Study description Evaluate City and identify future projects.

New Hydrologic or Hydraulic model? Yes Emergency Need? No Existing/Anticipated models in near term? Yes

County Rockwall Watershed HUC# (if known) 120301060409,120301060402,120301060502,120301060401,120100010

Drainage area (Square miles, est.) 30 Goal(s) 03000007, 03000008, 03000009, 03000010

100-Year Flood Risk Summary

Population at risk 1,012 # of structures 209 Critical facilities 1

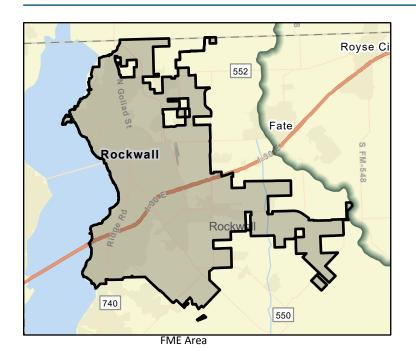
Flood risk type: Riverine? Yes Coastal? No Local? No Playa? No Other? No

Farm/Ranch land impacted (acres) 693 Roadway(s) impacted (length) 10

Number of low water crossings 5 Historical road closures -

Estimated Cost and Funding Availability

Total Cost \$500,000 Amount of Available Funding 50,000 Federal funding availability Yes





Title City of Everman DMP



ID# 031000062

Sponsor (name of entity, not person) Everman

RFPG recommend? Yes Reason for Recommendation

Action aligns with goals and meets TWDB guidance

Study Details

Study type Watershed Planning

Study description Evaluate City and identify future projects.

New Hydrologic or Hydraulic model? Yes Emergency Need? No Existing/Anticipated models in near term? Yes

County Tarrant Watershed HUC# (if known) 120301020403

Drainage area (Square miles, est.) 2 Goal(s) 03000007, 03000008, 03000009, 03000010

100-Year Flood Risk Summary

Population at risk 1,006 # of structures 272 Critical facilities 4

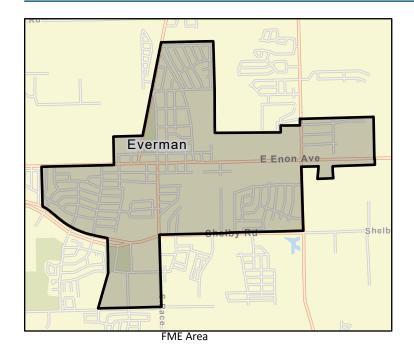
Flood risk type: Riverine? Yes Coastal? No Local? No Playa? No Other? No

Farm/Ranch land impacted (acres) 86 Roadway(s) impacted (length) 6

Number of low water crossings 8 Historical road closures

Estimated Cost and Funding Availability

Total Cost \$250,000 Amount of Available Funding 25,000 Federal funding availability Yes





Title City of Colleyville DMP

REGIONAL FLOOD PLANNING GROUP

ID# 031000063

Sponsor (name of entity, not person) Colleyville

RFPG recommend? Yes Reason for Recommendation

Action aligns with goals and meets TWDB guidance

Study Details

Study type Watershed Planning

Study description Evaluate City and identify future projects.

New Hydrologic or Hydraulic model? Yes Emergency Need? No Existing/Anticipated models in near term? Yes

County Tarrant Watershed HUC# (if known) 120301020704,120301020505,120301020703

Drainage area (Square miles, est.) 13 Goal(s) 03000007, 03000008, 03000009, 03000010

100-Year Flood Risk Summary

Population at risk 735 # of structures 156 Critical facilities 2

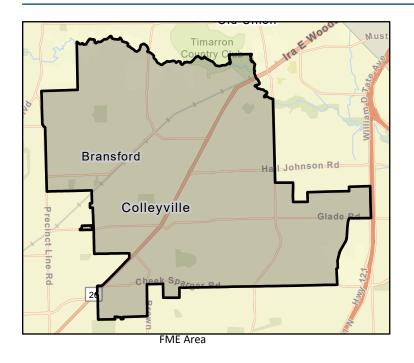
Flood risk type: Riverine? Yes Coastal? No Local? No Playa? No Other? No

Farm/Ranch land impacted (acres) 132 Roadway(s) impacted (length) 5

Number of low water crossings 4 Historical road closures -

Estimated Cost and Funding Availability

Total Cost \$500,000 Amount of Available Funding 450,000 Federal funding availability Yes





Title Haltom City DMP

REGIONAL FLOOD PLANNING GROUP

ID# 031000064

Sponsor (name of entity, not person) Haltom City

RFPG recommend? Yes Reason for Recommendation

Action aligns with goals and meets TWDB guidance

Study Details

Study type Watershed Planning

Study description Evaluate City and identify future projects.

New Hydrologic or Hydraulic model? Yes Emergency Need? No Existing/Anticipated models in near term? Yes

County Tarrant Watershed HUC# (if known) 120301020504,120301020503

Drainage area (Square miles, est.) 12 Goal(s) 03000007, 03000008, 03000009, 03000010

100-Year Flood Risk Summary

Population at risk 6,002 # of structures 1,049 Critical facilities 6

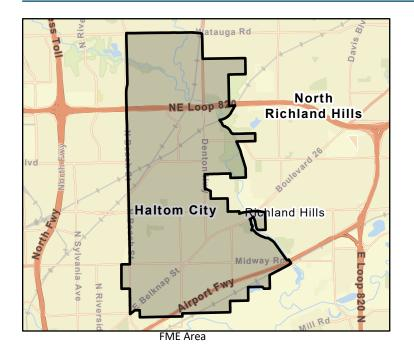
Flood risk type: Riverine? Yes Coastal? No Local? No Playa? No Other? No

Farm/Ranch land impacted (acres) 72 Roadway(s) impacted (length) 23

Number of low water crossings 7 Historical road closures -

Estimated Cost and Funding Availability

Total Cost \$500,000 Amount of Available Funding 50,000 Federal funding availability Yes





Title City of Southlake DMP



ID# 031000065

Sponsor (name of entity, not person) Southlake

RFPG recommend? Yes Reason for Recommendation

Action aligns with goals and meets TWDB guidance

Study Details

Study type Watershed Planning

Study description Evaluate City and identify future projects.

New Hydrologic or Hydraulic model? Yes Emergency Need? No Existing/Anticipated models in near term? Yes

County Tarrant Watershed HUC# (if known) 120301040306,120301040305,120301020703

Drainage area (Square miles, est.) 22 Goal(s) 03000007, 03000008, 03000009, 03000010

100-Year Flood Risk Summary

Population at risk 359 # of structures 88 Critical facilities 1

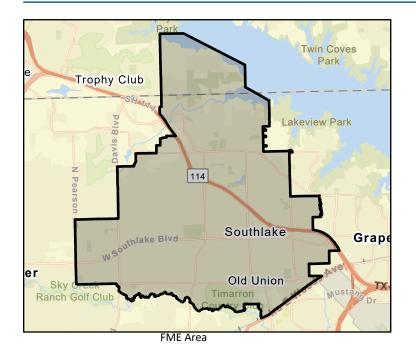
Flood risk type: Riverine? Yes Coastal? No Local? No Playa? No Other? No

Farm/Ranch land impacted (acres) 121 Roadway(s) impacted (length) 3

Number of low water crossings 10 Historical road closures -

Estimated Cost and Funding Availability

Total Cost \$500,000 Amount of Available Funding 25,000 Federal funding availability Yes





Title City of North Richland Hills DMP



ID# 031000066

Sponsor (name of entity, not person) North Richland Hills

RFPG recommend? Yes Reason for Recommendation

Action aligns with goals and meets TWDB guidance

Study Details

Study type Watershed Planning

Study description Evaluate City and identify future projects.

New Hydrologic or Hydraulic model? Yes Emergency Need? No Existing/Anticipated models in near term? Yes

County Tarrant Watershed HUC# (if known) 120301020504,120301020704,120301020505,120301020703,120301020

Drainage area (Square miles, est.) 18 Goal(s) 03000007, 03000008, 03000009, 03000010

100-Year Flood Risk Summary

Population at risk 1,194 # of structures 314 Critical facilities 2

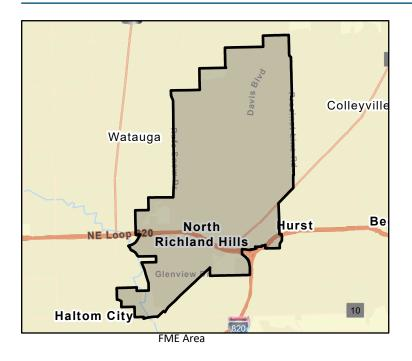
Flood risk type: Riverine? Yes Coastal? No Local? No Playa? No Other? No

Farm/Ranch land impacted (acres) 44 Roadway(s) impacted (length) 9

Number of low water crossings 10 Historical road closures

Estimated Cost and Funding Availability

Total Cost \$500,000 Amount of Available Funding 50,000 Federal funding availability Yes





Title City of Trinidad DMP



ID# 031000068

Sponsor (name of entity, not person) Trinidad

RFPG recommend? Yes Reason for Recommendation

Action aligns with goals and meets TWDB guidance

Study Details

Study type Watershed Planning

Study description Evaluate City and identify future projects.

New Hydrologic or Hydraulic model? Yes Emergency Need? No Existing/Anticipated models in near term? Yes

County Henderson Watershed HUC# (if known) 120301050504,120301070310,120301070311

Drainage area (Square miles, est.) 15 Goal(s) 03000007, 03000008, 03000009, 03000010

100-Year Flood Risk Summary

Population at risk 0 # of structures 0 Critical facilities 0

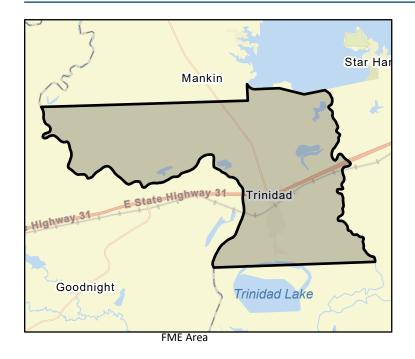
Flood risk type: Riverine? Yes Coastal? No Local? No Playa? No Other? No

Farm/Ranch land impacted (acres) 0 Roadway(s) impacted (length) 3

Number of low water crossings 0 Historical road closures -

Estimated Cost and Funding Availability

Total Cost \$250,000 Amount of Available Funding 25,000 Federal funding availability Yes





Title Cedar Hill-DeSoto-Duncanville DMP



ID# 031000069

Sponsor (name of entity, not person) Cedar Hil, DeSoto, Duncanville

RFPG recommend? Yes Reason for Recommendation Action aligns with goals and meets TWDB guidance

Study Details

Study type Watershed Planning

Study description Evaluate City and identify future projects.

New Hydrologic or Hydraulic model? Yes Emergency Need? No Existing/Anticipated models in near term? Yes

County Dallas Watershed HUC# (if known) 120301020603,120301050107,120301050301,120301020606,120301050

Drainage area (Square miles, est.) 68 Goal(s) 03000007, 03000008, 03000009, 03000010

100-Year Flood Risk Summary

Population at risk 9,333 # of structures 1,289 Critical facilities 8

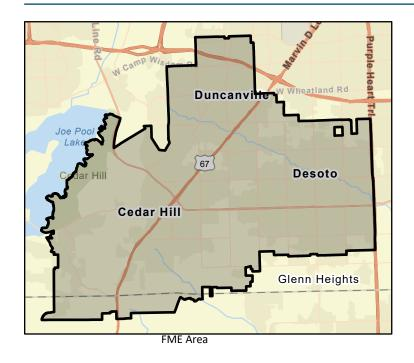
Flood risk type: Riverine? Yes Coastal? No Local? No Playa? No Other? No

Farm/Ranch land impacted (acres) 455 Roadway(s) impacted (length) 42

Number of low water crossings 18 Historical road closures -

Estimated Cost and Funding Availability

Total Cost \$1,000,000 Amount of Available Funding 100,000 Federal funding availability Yes





Title City of Athens DMP

REGIONAL FLOOD PLANNING GROUP

ID# 031000070

Sponsor (name of entity, not person) Athens

RFPG recommend? Yes Reason for Recommendation

Action aligns with goals and meets TWDB guidance

Study Details

Study type Watershed Planning

Study description Evaluate City and identify future projects.

New Hydrologic or Hydraulic model? Yes Emergency Need? No Existing/Anticipated models in near term? Yes

County Henderson Watershed HUC# (if known) 120302010202,120301070308,120200010303,120302010201,120301070

Drainage area (Square miles, est.) 13 Goal(s) 03000007, 03000008, 03000009, 03000010

100-Year Flood Risk Summary

Population at risk 964 # of structures 125 Critical facilities 4

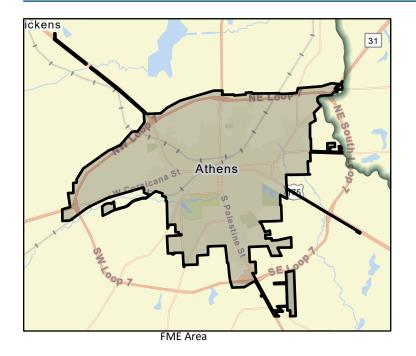
Flood risk type: Riverine? Yes Coastal? No Local? No Playa? No Other? No

Farm/Ranch land impacted (acres) 139 Roadway(s) impacted (length) 7

Number of low water crossings 6 Historical road closures

Estimated Cost and Funding Availability

Total Cost \$250,000 Amount of Available Funding 25,000 Federal funding availability Yes





Title Sansom Park DMP

STRINIT

ID# 031000071

Sponsor (name of entity, not person) Sansom Park

RFPG recommend? Yes Reason for Recommendation Action aligns with goals and meets TWDB guidance

Study Details

Study type Watershed Planning

Study description Evaluate City and identify future projects.

New Hydrologic or Hydraulic model? Yes Emergency Need? No Existing/Anticipated models in near term? Yes

Watershed HUC# (if known) 120301020105,120301020501,120301020104,120301020101 County Tarrant

Drainage area (Square miles, est.) 1 Goal(s) 03000007, 03000008, 03000009, 03000010

100-Year Flood Risk Summary

Critical facilities 1 Population at risk 0 # of structures 0

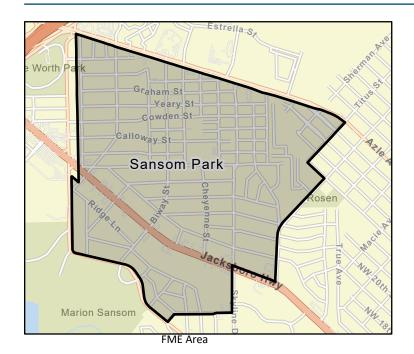
Coastal? No Local? No Flood risk type: Riverine? Yes Playa? No Other? No

Farm/Ranch land impacted (acres) 0 Roadway(s) impacted (length) 0

Number of low water crossings Historical road closures

Estimated Cost and Funding Availability

Total Cost \$250,000 Amount of Available Funding 25,000 Federal funding availability Yes





Title City of Decatur DMP



ID# 031000072

Sponsor (name of entity, not person) Decatur

RFPG recommend? Yes Reason for Recommendation

Action aligns with goals and meets TWDB guidance

Study Details

Study type Watershed Planning

Study description Evaluate City and identify future projects.

New Hydrologic or Hydraulic model? Yes Emergency Need? No Existing/Anticipated models in near term? Yes

County Wise Watershed HUC# (if known) 120301010604,120301010601,120301040203,120301010511,120301040

Drainage area (Square miles, est.) 9 Goal(s) 03000007, 03000008, 03000009, 03000010

100-Year Flood Risk Summary

Population at risk 298 # of structures 34 Critical facilities 1

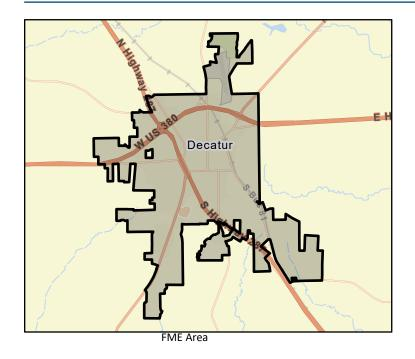
Flood risk type: Riverine? Yes Coastal? No Local? No Playa? No Other? No

Farm/Ranch land impacted (acres) 115 Roadway(s) impacted (length) 3

Number of low water crossings 0 Historical road closures -

Estimated Cost and Funding Availability

Total Cost \$250,000 Amount of Available Funding 25,000 Federal funding availability Yes





Title City of Waxahachie DMP (Phase 2 Continuation)



ID# 031000073

Sponsor (name of entity, not person) Waxahachie

RFPG recommend? Yes Reason for Recommendation Action aligns with goals and meets TWDB guidance

Study Details

Study type Watershed Planning

Study description Evaluate City and identify future projects. Continue efforts of current DMP Phase 2 efforts.

New Hydrologic or Hydraulic model? Yes Emergency Need? No Existing/Anticipated models in near term? Yes

County Ellis Watershed HUC# (if known) 120301090302,120301090307,120301050302,120301090305,120301090

Drainage area (Square miles, est.) 49 Goal(s) 03000007, 03000008, 03000009, 03000010

100-Year Flood Risk Summary

Population at risk 2,389 # of structures 490 Critical facilities 6

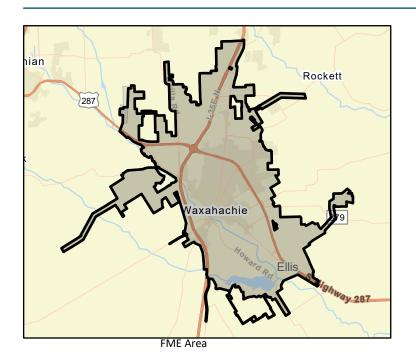
Flood risk type: Riverine? Yes Coastal? No Local? No Playa? No Other? No

Farm/Ranch land impacted (acres) 2,152 Roadway(s) impacted (length) 32

Number of low water crossings 0 Historical road closures -

Estimated Cost and Funding Availability

Total Cost \$752,000 Amount of Available Funding 75,200 Federal funding availability Yes





Title City of Crockett DMP



ID# 031000074

Sponsor (name of entity, not person) Crockett

RFPG recommend? Yes Reason for Recommendation

Action aligns with goals and meets TWDB guidance

Study Details

Study type Watershed Planning

Study description Evaluate City and identify future projects.

New Hydrologic or Hydraulic model? Yes Emergency Need? No Existing/Anticipated models in near term? Yes

County Houston Watershed HUC# (if known) 120302010705,120302020702

Drainage area (Square miles, est.) 9 Goal(s) 03000007, 03000008, 03000009, 03000010

100-Year Flood Risk Summary

Population at risk 241 # of structures 136 Critical facilities 4

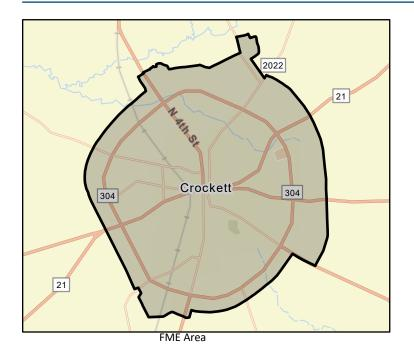
Flood risk type: Riverine? Yes Coastal? No Local? No Playa? No Other? No

Farm/Ranch land impacted (acres) 149 Roadway(s) impacted (length) 6

Number of low water crossings 0 Historical road closures -

Estimated Cost and Funding Availability

Total Cost \$250,000 Amount of Available Funding 25,000 Federal funding availability Yes





Title Town of Dish DMP

STRINIT

ID# 031000075

Sponsor (name of entity, not person) Dish

RFPG recommend? Yes

Reason for Recommendation

Action aligns with goals and meets TWDB guidance

Study Details

Study type Watershed Planning

Study description Evaluate City and identify future projects.

New Hydrologic or Hydraulic model? Yes Existing/Anticipated models in near term? Yes Emergency Need? No

120301040205 County Denton Watershed HUC# (if known)

Drainage area (Square miles, est.) 2 Goal(s) 03000007, 03000008, 03000009, 03000010

100-Year Flood Risk Summary

Critical facilities 0 Population at risk 13 # of structures 8

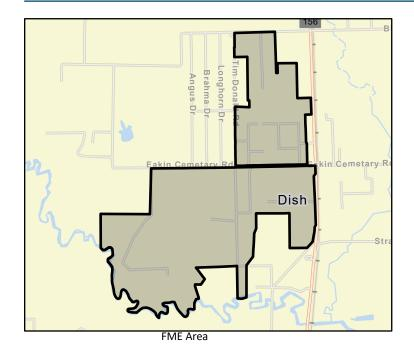
Coastal? No Local? No Playa? No Flood risk type: Riverine? Yes Other? No

Farm/Ranch land impacted (acres) 181 Roadway(s) impacted (length) 0

Number of low water crossings Historical road closures

Estimated Cost and Funding Availability

Total Cost \$250,000 Amount of Available Funding 25,000 Federal funding availability Yes





Title City of Corinth DMP



ID# 031000076

Sponsor (name of entity, not person) Corinth

RFPG recommend? Yes Reason for Recommendation

Action aligns with goals and meets TWDB guidance

Study Details

Study type Watershed Planning

Study description Evaluate City and identify future projects.

New Hydrologic or Hydraulic model? Yes Emergency Need? No Existing/Anticipated models in near term? Yes

County Denton Watershed HUC# (if known) 120301030902,120301030805

Drainage area (Square miles, est.) 8 Goal(s) 03000007, 03000008, 03000009, 03000010

100-Year Flood Risk Summary

Population at risk 361 # of structures 110 Critical facilities 2

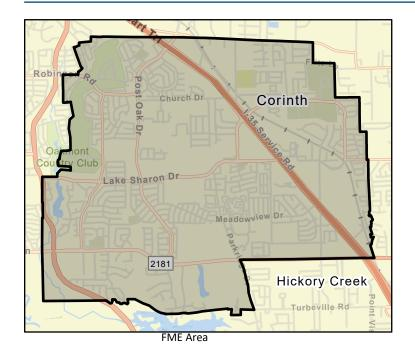
Flood risk type: Riverine? Yes Coastal? No Local? No Playa? No Other? No

Farm/Ranch land impacted (acres) 48 Roadway(s) impacted (length) 4

Number of low water crossings 1 Historical road closures -

Estimated Cost and Funding Availability

Total Cost \$250,000 Amount of Available Funding 25,000 Federal funding availability Yes





Title City of Keller DMP



ID# 031000077

Sponsor (name of entity, not person) Keller

RFPG recommend? Yes Reason for Recommendation

Action aligns with goals and meets TWDB guidance

Study Details

Study type Watershed Planning

Study description Evaluate City and identify future projects.

New Hydrologic or Hydraulic model? Yes Emergency Need? No Existing/Anticipated models in near term? Yes

County Tarrant Watershed HUC# (if known) 120301020704,120301040305,120301020703,120301020503

Drainage area (Square miles, est.) 18 Goal(s) 03000007, 03000008, 03000009, 03000010

100-Year Flood Risk Summary

Population at risk 4,380 # of structures 166 Critical facilities 4

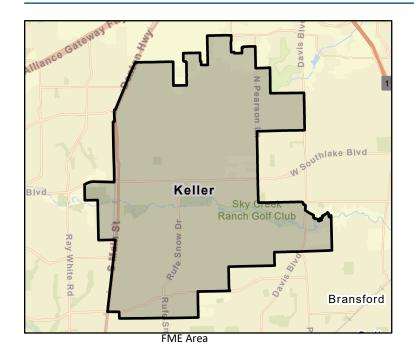
Flood risk type: Riverine? Yes Coastal? No Local? No Playa? No Other? No

Farm/Ranch land impacted (acres) 200 Roadway(s) impacted (length) 4

Number of low water crossings 10 Historical road closures -

Estimated Cost and Funding Availability

Total Cost \$500,000 Amount of Available Funding 500,000 Federal funding availability Yes





Title Anderson County DMP



ID# 031000078

Sponsor (name of entity, not person) Anderson County

RFPG recommend? Yes Reason for Recommendation

Action aligns with goals and meets TWDB guidance

Study Details

Study type Watershed Planning

Study description Evaluate County and identify future projects.

New Hydrologic or Hydraulic model? Yes Emergency Need? No Existing/Anticipated models in near term? Yes

County Anderson Watershed HUC# (if known) 120301020704,120301040305,120301020703,120301020503

Drainage area (Square miles, est.) 1,073 Goal(s) 03000007, 03000008, 03000009, 03000010

100-Year Flood Risk Summary

Population at risk 1,408 # of structures 667 Critical facilities 6

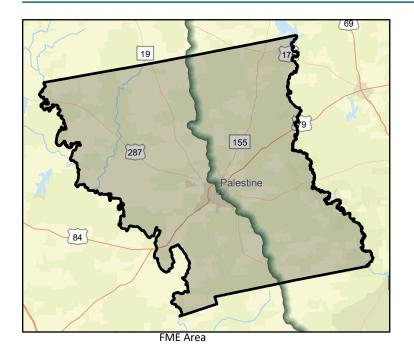
Flood risk type: Riverine? Yes Coastal? No Local? No Playa? No Other? No

Farm/Ranch land impacted (acres) 36,104 Roadway(s) impacted (length) 73

Number of low water crossings 6 Historical road closures -

Estimated Cost and Funding Availability

Total Cost \$500,000 Amount of Available Funding 0 Federal funding availability Yes





Title Cooke County DMP



ID# 031000079

Sponsor (name of entity, not person) Cooke County

,

RFPG recommend? Yes Reason for Recommendation

Action aligns with goals and meets TWDB guidance

Study Details

Study type Watershed Planning

Study description Evaluate County to identify future projects.

New Hydrologic or Hydraulic model? Yes Emergency Need? No Existing/Anticipated models in near term? Yes

County Cooke Watershed HUC# (if known) 120301020704,120301040305,120301020703,120301020503

Drainage area (Square miles, est.) 893 Goal(s) 03000007, 03000008, 03000009, 03000010

100-Year Flood Risk Summary

Population at risk 2,077 # of structures 1,328 Critical facilities 6

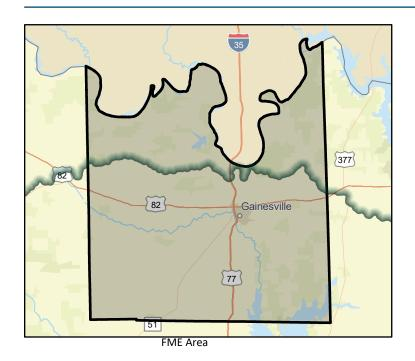
Flood risk type: Riverine? Yes Coastal? No Local? No Playa? No Other? No

Farm/Ranch land impacted (acres) 40,870 Roadway(s) impacted (length) 81

Number of low water crossings 32 Historical road closures -

Estimated Cost and Funding Availability

Total Cost \$500,000 Amount of Available Funding 50,000 Federal funding availability Yes





Title Fannin County DMP

REGIONAL ELOOD PLANNING GROUP

ID# 031000080

Sponsor (name of entity, not person) Fannin County

,

RFPG recommend? Yes Reason for Recommendation

Action aligns with goals and meets TWDB guidance

Study Details

Study type Watershed Planning

Study description Evaluate County and identify future projects.

New Hydrologic or Hydraulic model? Yes Emergency Need? No Existing/Anticipated models in near term? Yes

County Fannin Watershed HUC# (if known) 120301020704,120301040305,120301020703,120301020503

Drainage area (Square miles, est.) 897 Goal(s) 03000007, 03000008, 03000009, 03000010

100-Year Flood Risk Summary

Population at risk 93 # of structures 139 Critical facilities 0

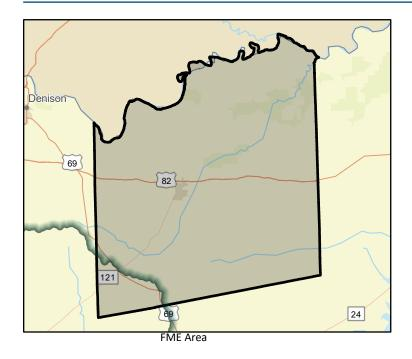
Flood risk type: Riverine? Yes Coastal? No Local? No Playa? No Other? No

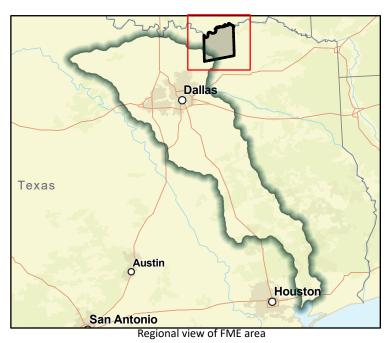
Farm/Ranch land impacted (acres) 1,783 Roadway(s) impacted (length) 4

Number of low water crossings 0 Historical road closures -

Estimated Cost and Funding Availability

Total Cost \$500,000 Amount of Available Funding 0 Federal funding availability Yes





Title Freestone County DMP



ID# 031000081

Sponsor (name of entity, not person) Freestone County, Fairfield, Streetman, Teague,

RFPG recommend? Yes Reason for Recommendation Action aligns with goals and meets TWDB guidance

Study Details

Study type Watershed Planning

Study description Evaluate County and identify future projects.

New Hydrologic or Hydraulic model? Yes Emergency Need? No Existing/Anticipated models in near term? Yes

County Freestone Watershed HUC# (if known) 120301020704,120301040305,120301020703,120301020503

Drainage area (Square miles, est.) 888 Goal(s) 03000007, 03000008, 03000009, 03000010

100-Year Flood Risk Summary

Population at risk 389 # of structures 557 Critical facilities 3

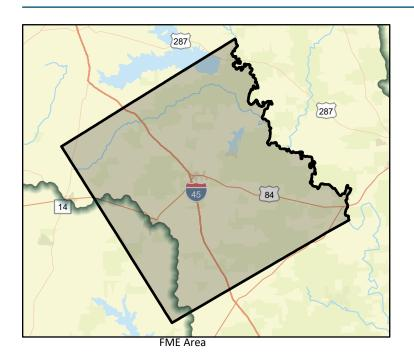
Flood risk type: Riverine? Yes Coastal? No Local? No Playa? No Other? No

Farm/Ranch land impacted (acres) 48,504 Roadway(s) impacted (length) 91

Number of low water crossings 2 Historical road closures -

Estimated Cost and Funding Availability

Total Cost \$500,000 Amount of Available Funding 50,000 Federal funding availability Yes





Title Houston County DMP



ID# 031000082

Sponsor (name of entity, not person) Houston County

,

RFPG recommend? Yes Reason for Recommendation

Action aligns with goals and meets TWDB guidance

Study Details

Study type Watershed Planning

Study description Evaluate County and Identify future projects.

New Hydrologic or Hydraulic model? Yes Emergency Need? No Existing/Anticipated models in near term? Yes

County Houston Watershed HUC# (if known) 120301020704,120301040305,120301020703,120301020503

Drainage area (Square miles, est.) 1,232 Goal(s) 03000007, 03000008, 03000009, 03000010

100-Year Flood Risk Summary

Population at risk 391 # of structures 454 Critical facilities 5

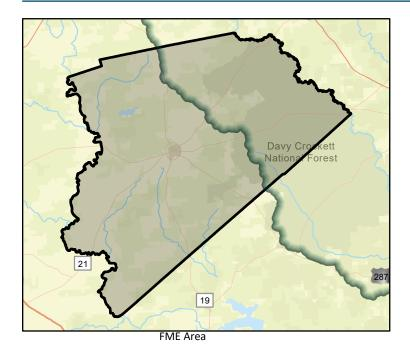
Flood risk type: Riverine? Yes Coastal? No Local? No Playa? No Other? No

Farm/Ranch land impacted (acres) 28,800 Roadway(s) impacted (length) 110

Number of low water crossings 18 Historical road closures -

Estimated Cost and Funding Availability

Total Cost \$500,000 Amount of Available Funding 50,000 Federal funding availability Yes





Title Jack County DMP



ID# 031000083

Sponsor (name of entity, not person) Jack County

RFPG recommend? Yes Reason for Recommendation

Action aligns with goals and meets TWDB guidance

Study Details

Study type Watershed Planning

Study description Evaluate County and identify future projects.

New Hydrologic or Hydraulic model? Yes Emergency Need? No Existing/Anticipated models in near term? Yes

County Jack Watershed HUC# (if known) 120301020704,120301040305,120301020703,120301020503

Drainage area (Square miles, est.) 917 Goal(s) 03000007, 03000008, 03000009, 03000010

100-Year Flood Risk Summary

Population at risk 231 # of structures 268 Critical facilities 0

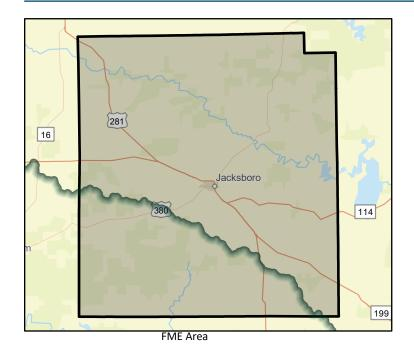
Flood risk type: Riverine? Yes Coastal? No Local? No Playa? No Other? No

Farm/Ranch land impacted (acres) 33,805 Roadway(s) impacted (length) 55

Number of low water crossings 6 Historical road closures -

Estimated Cost and Funding Availability

Total Cost \$500,000 Amount of Available Funding 50,000 Federal funding availability Yes





Title Johnson County DMP

STRINITY

ID# 031000084

Sponsor (name of entity, not person) Johnson County

RFPG recommend? Yes

Reason for Recommendation

Action aligns with goals and meets TWDB guidance

Study Details

Study type Watershed Planning

Study description Evaluate County and identify future projects.

New Hydrologic or Hydraulic model? Yes Emergency Need? No Existing/Anticipated models in near term? Yes

Watershed HUC# (if known) 120301020704,120301040305,120301020703,120301020503 County Johnson

Drainage area (Square miles, est.) 731 Goal(s) 03000007, 03000008, 03000009, 03000010

100-Year Flood Risk Summary

Critical facilities 12 Population at risk 4,897 # of structures 1,851

Coastal? No Playa? No Flood risk type: Riverine? Yes Local? No Other? No

Farm/Ranch land impacted (acres) 18,203 Roadway(s) impacted (length) 62

Number of low water crossings Historical road closures

Estimated Cost and Funding Availability

Total Cost \$500,000 Amount of Available Funding 0 Federal funding availability Yes





Title Leon County DMP



ID# 031000085

Sponsor (name of entity, not person) Leon County

zeon county

RFPG recommend? Yes Reason for Recommendation

Action aligns with goals and meets TWDB guidance

Study Details

Study type Watershed Planning

Study description Evaluate County and identify future projects.

New Hydrologic or Hydraulic model? Yes Emergency Need? No Existing/Anticipated models in near term? Yes

County Leon Watershed HUC# (if known) 120301020704,120301040305,120301020703,120301020503

Drainage area (Square miles, est.) 1,076 Goal(s) 03000007, 03000008, 03000009, 03000010

100-Year Flood Risk Summary

Population at risk 816 # of structures 730 Critical facilities 6

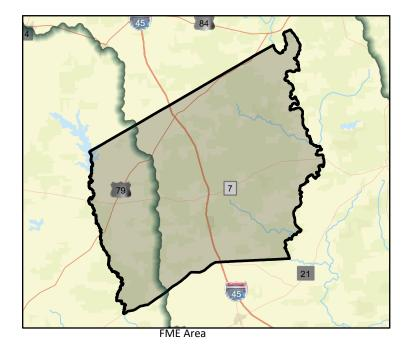
Flood risk type: Riverine? Yes Coastal? No Local? No Playa? No Other? No

Farm/Ranch land impacted (acres) 64,155 Roadway(s) impacted (length) 100

Number of low water crossings 5 Historical road closures -

Estimated Cost and Funding Availability

Total Cost \$500,000 Amount of Available Funding 50,000 Federal funding availability Yes





Title Liberty County DMP



ID# 031000086

Sponsor (name of entity, not person) Liberty County

RFPG recommend? Yes Reason for Recommendation

Action aligns with goals and meets TWDB guidance

Study Details

Study type Watershed Planning

Study description Evaluate County and identify future projects.

New Hydrologic or Hydraulic model? Yes Emergency Need? No Existing/Anticipated models in near term? Yes

Watershed HUC# (if known) 120301020704,120301040305,120301020703,120301020503 County Liberty

Drainage area (Square miles, est.) 1,169 Goal(s) 03000007, 03000008, 03000009, 03000010

100-Year Flood Risk Summary

Critical facilities 87 Population at risk 11,279 # of structures 7,897

Coastal? No Playa? No Flood risk type: Riverine? Yes Local? No Other? No

Farm/Ranch land impacted (acres) 69,006 Roadway(s) impacted (length) 257

Number of low water crossings Historical road closures

Estimated Cost and Funding Availability

Total Cost \$500,000 Amount of Available Funding 50,000 Federal funding availability Yes

